

local development framework

SPD 15

Final Adopted Version



April 2009

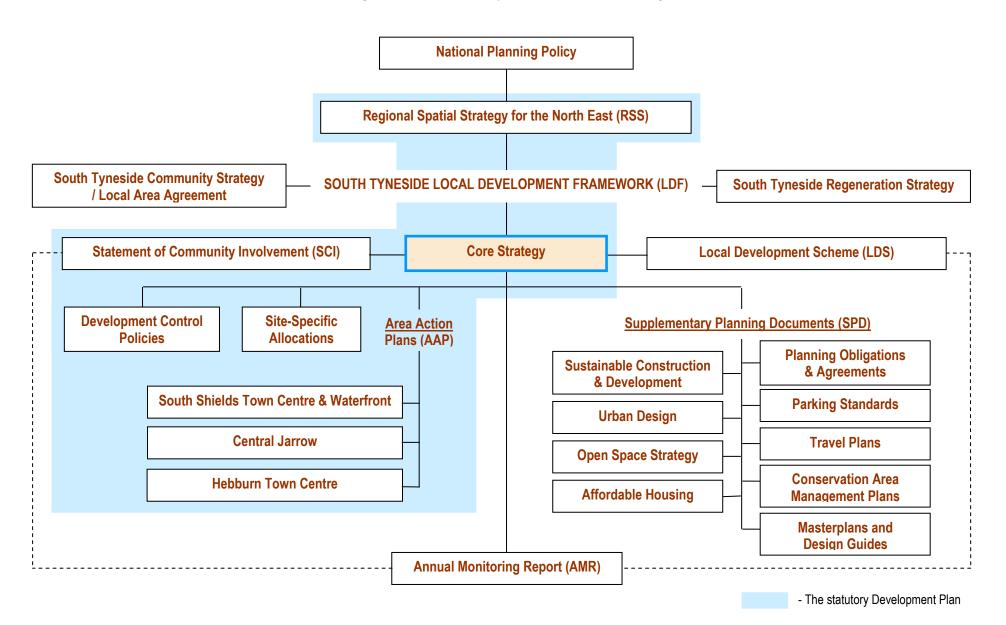


Final Adopted Version

SPD 15 East Boldon Conservation Area Management Plan

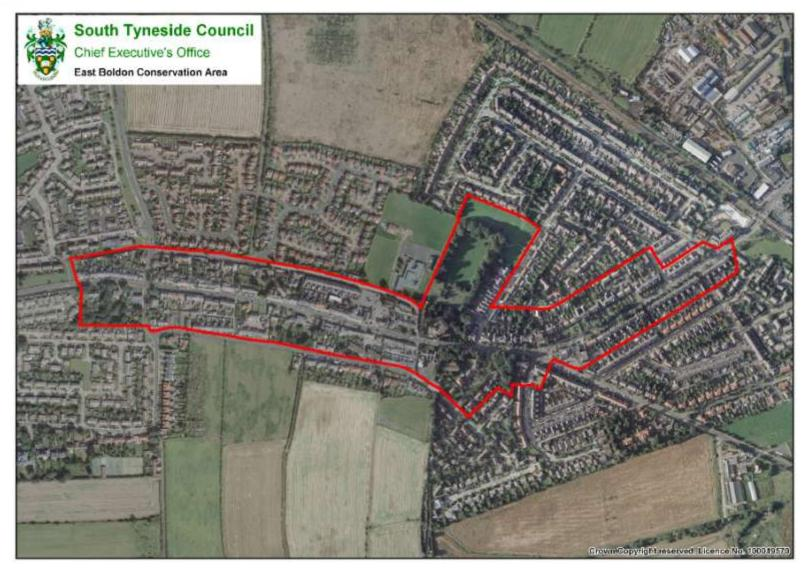
April 2009

South Tyneside Local Development Framework – Family Tree



Contents

	Page
Introduction Development Principles	1
2. Character Area 1: Front Street	14
3. Character Area 2: South Lane	10
4. Character Area 3: North Lane	17
5. Character Area 4: Eastern Growth and Station Road	18
6. Article 4 Directions	20
7. Streetscape	23
Annexes:	
A. Sustainability Appraisal	28
B. Further Guidance	38 38
B.1 Legislation B.2 Assessing Planning Applications	43
B.3 Detailed Guidance on Repairs, Alterations and Extensions	45
B.4 Shopfront Design Guidance	50
B.5 References and Further Reading	56





Cities Revealed® aerial photography copyright The GeoInformation® Group

East Boldon Conservation Area Management Plan

National/Regional/Local Guidance

PPS 1: Delivering Sustainable Development

PPS 3: Housing

PPG 15: Planning and the Historic Environment

PPG 16: Archaeology and Planning

The North East of England Plan Regional Spatial Strategy to 2021 (RSS)

Spirit of South Tyneside: South Tyneside's Community and Local Neighbourhood Renewal Strategy / Local Area Agreement (May 2008)

Transforming Together: South Tyneside's Regeneration Strategy (2004)

Unitary Development Plan (UDP)

Local Development Scheme (LDS)

Core Strategy

Development Control Policies (DPDs)

Supplementary Planning Documents (SPDs)

Guidance on the Management of Conservation Areas (2005), English Heritage

Guidance on Conservation Area Appraisals (2005), English Heritage

East Boldon Conservation Area Character Appraisal (2006)

South Tyneside Urban Design Framework (2006)

South Tyneside Streetscape Design Guide (2006)

Introduction

- 1.1 Everything we do is about achieving "a better future for South Tyneside's people". That is our vision for the Borough. To deliver a better future, one of our big challenges is to make South Tyneside a place where people choose to live, work and visit. This means developing new and exciting buildings whilst preserving our cultural heritage, beautiful coastline and countryside. It also means ensuring a quality range of homes, shops and businesses, parks and public spaces, all linked by an excellent transport system. All of these things need to be delivered through the planning system, and in particular the South Tyneside Local Development Framework (LDF). This will guide the future development and use of land and buildings in the Borough over the next 10-15 years, and replace the existing Unitary Development Plan (UDP).
- 1.2 The purpose of the East Boldon Conservation Area Management Plan is the next step after the publication of a Conservation Area Character Appraisal and is a direct response to the 1990 Planning (Listed Buildings and Conservation Areas) Act, which places a duty on local planning authorities to formulate and publish proposals for the preservation and enhancement of its Conservation Areas. Management Plans form part of the Local Development Framework (LDF) and will, as Supplementary Planning Documents (SPDs), be a key material consideration in the determining of development proposals.
- 1.3 East Boldon Conservation Area Management Plan encourages the Local Authority, developers, development professionals (e.g. planners, architects, landscape architects, highway engineers) and the local community to engage in the preservation and enhancement of the local historic environment. This will help enhance the special character and appearance of this important heritage asset.

Sustainability Appraisal and Appropriate Assessment

- 1.4 This Supplementary Planning Document has been assessed to see how well it meets a number of social, economic and environmental objectives. This is known as a Sustainability Appraisal, which is intended to help improve the document. The Sustainability Appraisal Report is included in this document at Annex A.
- 1.5 The content of the East Boldon Conservation Area Management Plan has been formally considered in relation to the requirement to undertake Appropriate Assessment of land use plans as set out under Article 6(3) and (4) of the European Communities (1992) Council Directive 92/43/EEC (the Habitats Directive) and as translated into English law through Schedule 1 of the Conservation (Natural Habitats, &c) (Amendment) (England and Wales) Regulations 2006 (Habitats Regulations).

- 1.6 The study area boundary of the East Boldon Conservation Area and the nature of the development principles set out have been considered in conjunction with advice taken from ecological experts on the location, conservation objectives and key vulnerabilities of the European Designated Sites and their interest features within or adjacent to South Tyneside that may potentially be impacted on or adversely affected by the said development principles.
- 1.7 It is concluded that the East Boldon Conservation Area Management Plan development principles do not have the potential to adversely affect the integrity of any European Designated Sites or related interest features and therefore no further Habitats Regulations Assessment work is required.

East Boldon Conservation Area

- 1.8 The East Boldon Conservation Area was designated in 1975 to cover the linear core of the old village and its short extensions east and west. In 1993 it was extended to take in most of Station Road but it still retains its neat, compact, linear shape as a defining features a two-row back lane on both sides and round the ends, and originally with a narrow green along the middle.
- 1.9 As a result of what has been mainly gradual, organic change, the Conservation Area has a diverse mix of architectural styles from the Seventeenth Century to the present day and a strong sense of place throughout which is worthy of conservation.
- 1.10 East Boldon Conservation Area Character Appraisal offers a more detailed analysis of the area and will be used to support development control decisions for the purposes of preserving and enhancing the character and appearance of the Conservation Area.
- 1.11 The key aims of the Management Plan are:
 - To raise awareness of the importance and value of local heritage;
 - To identify distinctive public realm character areas within the Conservation Area; provide guidance; and set out objectives to preserve and enhance buildings, structures and landscapes;
 - To provide tailored design guidance and set out actions for the enhancement and development of key sites within the Conservation Area;
 - To outline key statutory requirements with respect to development within the Conservation Area; provide guidance; and set out actions to secure the proper and effective application of these requirements; and

- To propose the implementation of management procedures to co-ordinate the delivery of new works and maintenance of public spaces.
- 1.12 The North East of England Plan Regional Spatial Strategy (RSS) forms the strategic part of the statutory development plan for the Borough. This is complemented at the local level by the **Local Development Framework** (LDF), which sets out the strategy, policies and proposals to which all development proposals will be assessed. The LDF replaces the Unitary Development Plan (UDP), although many saved UDP policies will retain development plan status until parts of the new system are adopted.
- 1.13 As a **Supplementary Planning Document**, this Management Plan is a key material consideration in the determining of development proposals. This Supplementary Planning Document is in support of the following Development Plan policies:

Unitary Development Plan – adopted October 1999

Environment

	AllOllillellf	
•	ENV5	Principles of Good Design and Access
•	ENV6	Historic Buildings
•	ENV7	Conservation Areas
•	ENV7/1	Conservation Areas: Enhancement Schemes
•	ENV7/8	Conservation Areas: East Boldon
•	ENV7/9	Conservation Areas: New Development
•	ENV7/10	Conservation Areas: Alterations to Unlisted Buildings
•	ENV7/11	Conservation Areas: Changes of Use
•	ENV8/2	Archaeology: Other Important Remains
•	ENV19/3	Nature Conservation: Other Protected Species
•	ENV23/1	Areas of High Landscape Value
•	ENV/23/2	Areas of Landscape Significance
•	ENV/23/3	Landscape and views from the Green Belt
•	ENV25	The purposes and boundary of the Green Belt in South Tyneside
•	ENV25/1	Green Belt: Control Over Development: New Development
•	ENV25/2	Green Belt: Reuse of Existing Buildings
•	ENV25/5	Green Belt: Landscape Improvements
•	ENV27	Stables and Other Horse Shelters

Natural Resources

NR10 Renewable Energy Development

Urban Design

UR1 General Principles: Urban RegenerationUR2 Transportation and Regeneration

Economic Development

- ED2 Development Control Considerations: Economic Development
- ED9 Telecommunications

Housing

- H2 Development Control Housing
- H5/2 Backland Development
- H7/2 Areas outside the Coverage of Proposal H7/1: Conversion to Guest or Boarding House
- H7/3 Hostels and Houses in Multiple Occupation
- H9 Gypsy Caravan Sites

Sport, Recreation and Leisure

- RL2 Development Control Sport, Recreation and Leisure
- RL4 Standards of Open Space Provision
- RL5 Protection and Retention of Existing Recreational Open Space
- RL6 Protection and Retention of Playing Fields
- RL9 Children's Play Areas
- RL10 Allotment Gardens
- RL11 Countryside Recreation

Social and Community Facilities

SC2 Development Control: Social and Community
 SC2/1 Development Control: A Safer Environment

Transport

• T2 Transport and Development Control

• T8 Mobility Impaired

• T17 Car and Cycle Parking

Shopping

• S2 Development Control Considerations – Shops and Retail Centres

Local Development Framework

Core Strategy (adopted June 2007)

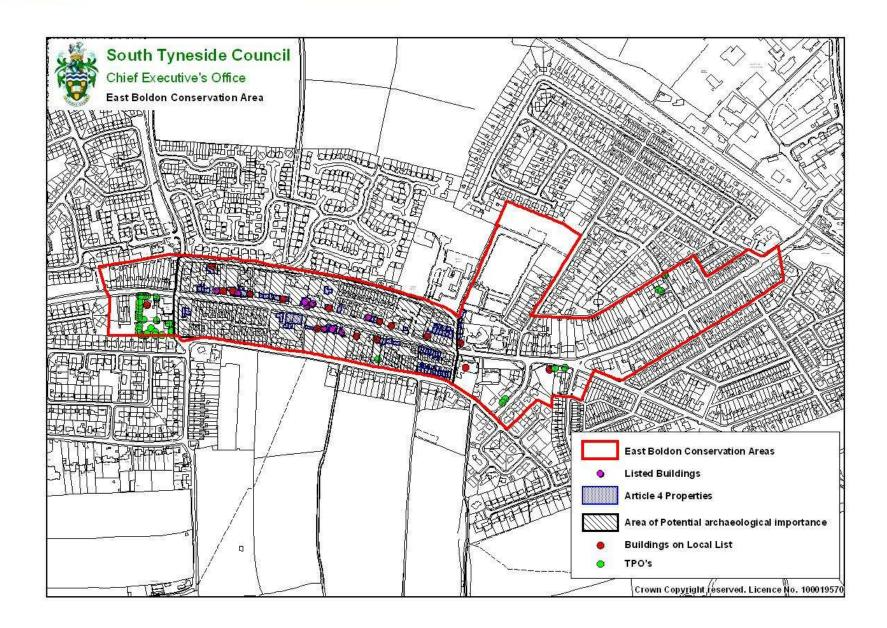
• ST1 Spatial Strategy for South Tyneside

ST2 Sustainable Urban Living

• SC1 Creating Sustainable Urban Areas

SC6
 Providing for Recreational Open Space, Sport and Leisure

• EA1 Local Character and Distinctiveness





The Council's Historic Environment Officer is always on hand to offer advice to owners on the upkeep and repair of their properties.

Issues Key Issues within East Boldon Conservation Area

- 1.14 This document seeks to offer some suggestions and solutions to the problems threatening the character and appearance of East Boldon Conservation Area.
- 1.15 East Boldon's historic buildings are increasingly under threat for a number of reasons, such as a lack of maintenance or insensitive alterations and continued pressure from development. The Council will therefore seek to:
 - Advise owners on repair and maintenance through best practice conservation principles
 - Ensure internal and external alterations to Listed Buildings preserve their architectural integrity and historic interest
 - Preserve the distinctive character and appearance of historic buildings and retain evidence of earlier, redundant architectural features and arrangements
 - Retain and reinstate historic roofscapes through the development control process
 - Ensure that all new development demonstrates the highest possible standards of architectural merit and adopts best practice design principles
 - Undertake an audit of the public realm with a view to rationalising street clutter and inappropriate road markings
 - Resist sub-division within building plots that would harm the special character and historic settlement pattern of the area
 - Provide design guidance and prepare development briefs, where necessary, for prominent development sites
 - Monitor the physical condition of buildings and other structures on a regular basis
 - Ensure that sites of known or potential archaeological significance are dealt with in an appropriate manner
- 1.16 East Boldon Conservation Area was also designated for the importance of its spaces. The Council will therefore seek to:
 - Ensure any new development will preserve key views of individual and groups of historic buildings
 - Undertake a detailed condition survey of existing trees and hedgerows and outline a management plan to ensure continued tree coverage and allow for incremental planting and biodiversity enhancements
 - Encourage the removal of inappropriate boundary treatments
 - Retain and protect areas of open space and views across open countryside

- 1.17 Through the application of national legislation and guidance the Council will also endeavour to:
 - Review and update the Local List (buildings of acknowledged architectural quality or historic significance)
 - Retain buildings that make a positive contribution to the character and appearance of the Conservation Area
 - Pursue Enforcement Action through the use of Urgent Works Notices, Repairs Notices and Section 215
 Notices
 - Review existing and propose additional Article 4 Directions

Development Principles

1.18 For the purposes of managing development within East Boldon Conservation Area, the Council will have particular regard to the following development principles:

CA-EB1 New Development

The Council will only permit development in, or affecting the setting of, East Boldon Conservation Area that protects, preserves and where possible enhances its character or appearance. New development will be required to:

- A) Retain and protect agricultural land, gardens, parks, recreational areas and any other areas of open space;
- C) Respect the scale, harmony and design of the surrounding buildings and the wider streetscape; and
- D) Retain healthy trees.

In particular, proposals involving the sub-division of the gardens of existing residential properties and other previously undeveloped land will normally be resisted.

CA-EB2 Archaeology

The Council will ensure the protection, preservation and, where possible, enhancement of [continued ...]



Nos. 40-42a Front Street succeed in echoing the modesty of the adjacent vernacular.

[CA-EB2 continued...]



Small incremental changes, such as the introduction of dormers to otherwise intact roofscapes, can dilute the special qualities of a Conservation Area.



Although unlisted, a proposal to demolish a building such as that above would normally be resisted. This Arts and Crafts inspired building is distinctive of the period and adds to the character of East Boldon Conservation Area.



Traditional magnesium limestone walling is an important feature in Fast Boldon

sites of archaeological interest through the development control process by:

- A) Requiring an archaeological assessment to be carried out, either in the form of a desk based assessment or field evaluation, in advance of the determination of planning consent where development proposals are likely to affect archaeological remains or sites of potential archaeological interest, as identified on the Sites and Monuments Record;
- B) Restricting development proposals that are likely to adversely affect archaeological remains:
- C) Requiring remains to be recorded in cases where in-situ preservation cannot be achieved; and
- D) Negotiating Section 106 Agreements for the protection, enhancement and interpretation of archaeological remains.

CA-EB3 Alterations to Buildings

Proposals involving the alteration of buildings within the Conservation Area must be appropriate in terms of scale and design. Materials must respect the age and character of the building. Proposals that are considered detrimental to the character and appearance of the building or the wider Conservation Area will be resisted.

CA-EB4 Demolition of Unlisted Buildings

The Council will resist proposals for demolition where a building is considered to make a positive contribution to the character or appearance of the Conservation Area. In instances where demolition is considered acceptable in principle, a formal application should be accompanied with detailed plans for redevelopment in order to avoid gaps being created in sensitive locations.

CA-EB5 Traditional Walls

A presumption will be made for the retention and protection of historic magnesian limestone walling found throughout East Boldon Conservation Area. Proposals to demolish significant historic boundary walls and their plinths will also normally be resisted.



Unsympathetic alterations to this property include a modern shopfront with intrusive signage.



This traditional shopfront has been obscured by overly large signage, whereas the signage on a nearby shopfront (shown below) respects the scale and proportions.



CA-EB6 Shopfronts

Where an existing shopfront contributes to the character of a building or area, it should normally be retained and restored rather than replaced. Proposals for new shopfronts or alterations to existing shopfronts will:

- A) Be constructed from appropriate, high quality materials;
- B) Respect the character and appearance of the buildings and the street into which it is to be installed;
- C) Respect the character and appearance of the local area;
- D) Exclude the use of external security shutters; and
- E) Be accessible.

The Council will encourage the replacement of poor quality shopfronts by more appropriate designs and materials that reflect the age and design of the host building.

Additional guidance on shopfront design should be referred to in Annex B.4.

CA-EB7 Signage and Advertisements

In considering proposals for new and replacement signage and adverts on shopfronts and other buildings in commercial use, regard should be had to the following principles:

- A) Hand painted lettering on timber fascias is the preferred option, although individual cast metal letters can be appropriate in some instances;
- B) Script style and scale should compliment the period of the building and the scale of the space available;
- C) Traditional hanging signs should be of a sympathetic scale and complement the scale of the building and be sited in an appropriate location;
- D) Projecting box signs and plastic signage are not acceptable; and
- E) Lighting proposals will be considered against the guidelines in Annex B.4.

Discontinuance action may be taken to secure the removal of existing advertisements which have a harmful impact upon the character or appearance of the Conservation Area.

1.19 Additional, more area-specific development principles are contained within the subsequent sections. All of the development principles in this document should be considered alongside the additional guidance and best practice principles detailed in Annex B. Regard should also be had to the East Boldon Conservation Area Character Appraisal.



Character Area 1 represents Front Street, which forms the historic core of East Boldon.



Character Areas 2 and 3 are the once rural lanes running around the back of the village core. Above: South Lane. Below: North Lane.



Character Area 4 is later growth east to Black's Corner (below), down Station Road, and including Grange Park.



- 1.20 Residential properties normally benefit from permitted development rights. This allows owners to undertake certain minor alterations without the need for Planning Consent. However, properties in Conservation Areas automatically have some of these permitted development rights removed. Annex B provides more detailed guidance. If you are in any doubt, you are advised to contact the Area Planning Team on 0191 424 7421 before carrying out any works to your property. They will advise you as to whether or not you need to apply for Conservation Area Consent.
- 1.21 Regardless of whether Planning or Conservation Area Consent is required for a specific action, protected species must be considered when undertaking maintenance, building and development works to ensure that offences are not committed. In addition, all trees above sapling size in a Conservation Area are automatically protected until the Council has agreed whether or not the proposed tree works can take place. Additional information on Protected Species and Tree legislation can be referred to in Annex B.1.
- 1.22 In order to compliment the East Boldon Conservation Area Character Appraisal, the Management Plan has been divided into four distinct character areas for more detailed analysis of the key issues:

Character Area 1 Front Street

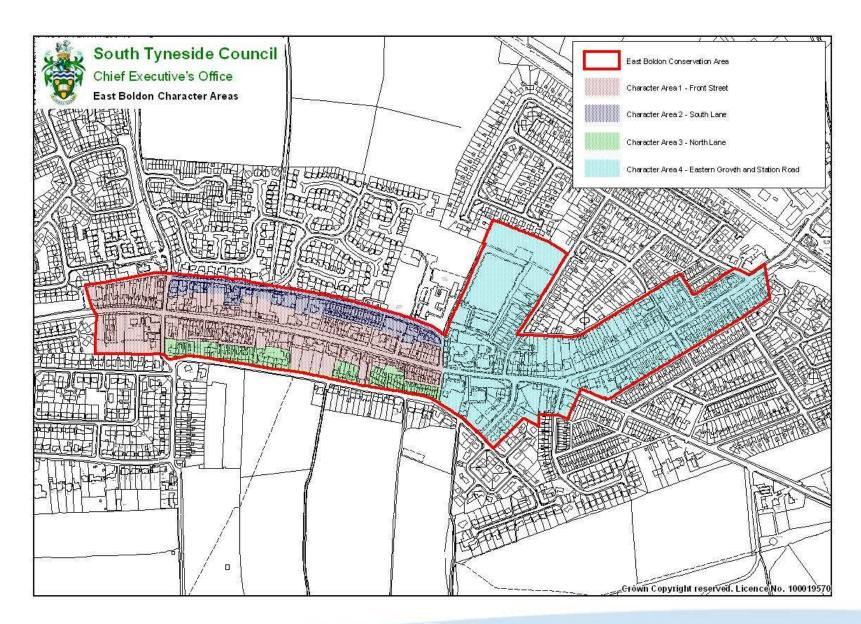
Character Area 2 South Lane

Character Area 3 North Lane

Character Area 4 Eastern Growth and Station Road

- 1.23 The historic built environment (buildings and structures) and the public realm (landscape, open spaces and streets) characterise each area. Important defining characteristics include:
 - Building and structure age, design, layout, size and use
 - Agricultural land, fields, gardens, parks, recreational areas, and any other areas of open space
 - Significant boundary walls
 - Landscape, and
 - Road and footpath networks
- 1.24 For each character area, a brief description highlights key aspects of the historic and architectural importance of the historic environment and the significant threats to the effective preservation and enhancement of the area. These are taken from the Conservation Area Character Appraisal, which offers a more detailed analysis of the

area. The Management Plan then sets out specific management development principles and actions for the preservation and enhancement of East Boldon Conservation Area's buildings, structures, streets, landscapes and open spaces.



Character Area 1: Front Street



Front Street has long linear views and an interesting, eclectic mix of building types and forms from three main periods of development.



Nos. 40-42a: An inventive 1970s infill which echoes the modesty of the adjacent vernacular group (nos. 30-36). With good materials and a simple built form, they are a positive Twentieth Century project which has enhanced the street at a prominent point.

Character Area 1: Front Street

2.1 The core of East Boldon is a long straight section of the historic Newcastle-Sunderland road which has grown and evolved organically. With its interesting and eclectic mix of buildings, and range of neighbourhood uses, the street retains a strong local village feel and, despite constant through traffic, is an attractive and inviting place to be. Historic surfaces and street furniture are few and far between but a neat 1970s public realm scheme on the north side did include some natural materials.

Action A-EB1 Environmental Improvements to Front Street

The Council will endeavour to ensure that any future improvement works to Front Street:

- A) Reinforce the distinct qualities and character of the area;
- B) Secure the use of appropriate materials and street furniture; and
- C) Improve accessibility for the widest range of users.

Detailed streetscape guidance is set out in Section 7.

2.2 At several places along Front Street, narrow passageways lead through to North Lane and South Lane. Representative of the area's early development history, many are lined with magnesian limestone walls and retain a rural feel. The East Boldon Conservation Area Character Appraisal highlights the most significant boundary walls. However, proposals involving any historical boundary enclosure will be assessed against CA-EB5 Traditional Walls, which seeks to protect and enhance these important features.

Action A-EB2 Historic Passageways

The Council will seek to pursue opportunities to enhance the surviving historic passageways and ensure that any improvements are carried out in a sympathetic manner through the use of appropriate methods and materials.

2.3 Front Street has seen three broad phases of development: Seventeenth and Eighteenth Century buildings with rural origins mainly on the north side and in the centre; Victorian and Edwardian suburban development at either end of the street; and mostly sensitive Twentieth Century infill. A former linear village green in the centre is now largely built over. Ribbon development heading out from the west end of the core echoed that at the east end by



This historic gap site along Front Street, located between Fontenette and Shadwell Towers, should be conserved. Development of such sites would be harmful to the overall character and appearance of the Conservation Area.



The design of this infill building has had a detrimental impact on the streetscene.



The village butcher's shop is one of the earliest buildings in this part of the street. It has changed little over the last 150 years and makes a significant contribution to the local scene.

creating a pinch-point arrival marked by trees, but on a smaller scale (see Character Area 4). Although some large plots with tall local stone boundary walls and outbuildings still survive (e.g. Boldon Lodge), many gardens and yards have been redeveloped; particularly those facing North and South Lanes (see Character Areas 2 and 3). There are one or two potential gap sites in the continuous frontage that should be retained in their current form. In this respect, regard should be had to CA-EB1 New Development.

- 2.4 East Boldon has a significant collection of historic buildings that includes Georgian farmhouses, grand villas, rubble stone vernacular cottages and redbrick terraces, as well as larger landmark churches and pubs. Some are relatively plain, whilst others show considerable architectural flare. Many buildings are Listed or on the Local List (Section 6, Paragraph 6.8), and many are well conserved, but there are a few modernisations and extensions which are overly dominant. Incremental alterations are noticeable, harming the character and appearance of individual buildings and the unity of groups. These include replacement windows and doors, altered window openings, lost chimneys, render, pebbledash, and Velux-style rooflights.
- 2.5 The Council has identified a number of properties as having original features that require preservation. These include Shield Hurst, Aysgarth House and Fontenette on the south side opposite Western Terrace, where original joinery survives as well as unpainted stone detailing that is rare in the Conservation Area. Section 6: Article 4 Directions looks at the steps that can be taken to protect these and other buildings' special architectural or historic features from future loss or damage. When considering carrying out alterations, particular regard should be had to CA-EB3 Alterations to Buildings and the additional guidance set out in Annex B.
- 2.6 Whilst there are a number of good quality, well-designed shop and pub frontages along Front Street, there are also a number of shopfronts that are considered detrimental to the character and appearance of the Conservation Area. When considering proposals for alterations to shopfronts or for new or replacement signage and adverts, the Council will have regard to CA-EB6 Shopfronts and CA-EB7 Signage and Advertisements. These development principles should be read in conjunction with the guidance set out in Annex B.4 before considering undertaking any works.

Character Area 2: South Lane



Open views to the South.



Some evidence of rural origins survives in alleyways and tall limestone boundary walls.



Sensitive conversion of Victoria Farm.

Character Area 2: South Lane

3.1 South Lane was laid out as the rear service access to plots in Front Street, running parallel to Front Street effectively as a mirror image of North Lane (Character Area 3). From the mid-Nineteenth Century, however, its character began to change from rural lane to Victorian suburban street, with incremental housing and ad hoc ribbon development occurring, mainly at either end. Several Front Street plots near the centre of the lane retain tall rear boundary walls and thick trees, much as the whole lane would have once looked. The view out across open fields is extremely significant to the whole village's setting. This land also forms part of the Borough's Green Belt, which is protected from development.

CA-EB8 Protection of Open Space

The Council will resist proposals to develop the open space to the south of South Lane.

3.2 Four historic passageways linking South Lane to Front Street survive. Some of these lanes are lined with tall local magnesian limestone walls. Early but altered outbuildings and fragments of plot division walls also reveal something of South Lane's original back lane character.

CA-EB9 Demolition and Conversion of Historic Outbuildings

The Council will resist proposals to demolish historic outbuildings and will ensure that the conversion of historic buildings is carried out in a sympathetic manner.

There is late Victorian development at either end of South Lane. Victoria Terrace is a particularly attractive group of two storey red-brick houses, intact in basic form and materials but with some detailed incremental change. Prospect Terrace is a visually attractive though altered group of Sunderland Cottages, with some conversion of attic space and addition of large dormers. It is important that where properties are largely unaltered, their remaining features are protected through the use of Article 4 Directions. This is explained in more detail in Section 6.

Character Area 3: North Lane



Tall magnesian limestone walls with copes and stout buttresses are impressive townscape features designed to define and protect the estates within.



A small remnant of rural setting towards the centre of the lane.

Character Area 3: North Lane

- 4.1 Like South Lane, North Lane/North Road was the rear service access to Front Street's housing and farms. From the mid-Nineteenth Century it developed as a suburban street with terraced housing, mid to late-Twentieth Century infill, and a relatively high amount of demolition (some still left as large surface car-parking). Three passageways survive linking North Lane to Front Street. Some are lined with local magnesian limestone and old brickwork.
- 4.2 The strong edge here between the village and its rural setting was destroyed by two large housing estates built hard up against North Lane/Road in the 1990s (although it has little visual impact from inside the historic core). Nevertheless, several plots still back onto North Lane/Road with significant tall rear boundary walls and mature tree cover, albeit notably reduced in recent decades. This best represents the enclosed, introspective nature of East Boldon's historic boundary. There remains an important fragment of 'unimproved' rural lane and verge, plus historic street furniture in several places.

Action A-EB3 Rural Lanes and Verges

The Council will seek to preserve and enhance rural lanes and verges. Repairs must be in keeping with age and character.

- 4.3 A few interesting historic buildings survive here, some potentially incorporating earlier buildings. These include vibrant Edwardian terraces with good rhythm and unity. Several large plots that were once gardens or cleared farmyards have been built over with either single houses or groups of dwellings using materials which are too formal, domestic and suburban to echo the lane's rural origins, or which are inherently weak designs. A few historic outbuildings survive in poor condition.
- 4.4 In order to protect important features from loss through permitted development rights, the Council will consider the use of Article 4 Directions. Nos. 1-10 North Lane and Nos. 11-19 North Road could benefit from such protection. Article 4 Directions are explained in more detail in Section 6.

Character Area 4: Eastern Growth and Station Road



Grange Park has two different character areas; the demolished villa's 'lost' gardens with snaking paths and ornamental shrubs, and the flatter, more open parkland to the north created at the turn of the Twentieth Century.



Varied, high quality, well detailed architecture on Station Road has created mature, desirable suburban housing with many original features intact.



Character Area 4: Eastern Growth and Station Road

5.1 Since the 1860s, suburban commuter housing grew outside the village's original three streets, doubling its length along Station Road. The new focus of the infant school, Romanesque parish church and war memorial are shrouded in tree cover (partially depleted), whilst Grange Park has stimulating 'lost' gardens, ornamental beds and tree-lined fields, albeit with some over-maturity and vandalism. Tree-shrouded Black's Corner is a busy junction with high levels of traffic and clutter.

Action A-EB4 Grange Park

The Council recognises the role of recreation grounds in the wider green infrastructure network and seeks to pursue opportunities to enhance Grange Park as a community asset whilst retaining its historic character and carefully managing mature trees to ensure that a desirable tree canopy is maintained.

- Most of the sub-area (Station Road and the tops of surrounding streets) consists of mature residential streets. Here, high quality Victorian and Edwardian housing in authentic architectural styles was developed mainly in terraces and semis. This housing varies from cheerful mid-Victorian cottages, through imposing buff brick terraces, and low density paired villas behind deep gardens, to smart red-brick terraces with elaborate features. Most are mature and authentic with good survival of original window, door and high level features. Boundary walls (but not railings) are mostly intact (some groups have a discordant mix), and most gardens are private and rich with trees and shrubs. There is modest replacement and loss of features, notably joinery and decoration, and some artificial materials. Later offshoots and garages do not harm an overall sense of unity, the rears enhanced by boundary walls and a few early outbuildings. Later Twentieth Century infill does not, in general, achieve the same scale, detail and quality, although a few 1930s buildings, although intrinsically intrusive, are distinctive and rare. In order to protect important features from loss through permitted development rights, the Council will consider the use of Article 4 Directions. This is explained in more detail in Section 6.
- 5.3 Development proposals will be assessed against CA-EB3 Alterations to Buildings.
- Two terraces of Edwardian shops and flats, one at each end of Station Road, are generally of good quality with significant original or early bank and shopfronts. When considering proposals for alterations to shopfronts or for new or replacement signage and adverts, the Council will have regard to CA-EB6 Shopfronts and CA-EB7



The forecourt is an attractive focus, but is cluttered by an uncoordinated collection of street furniture dominated by large concrete flower tubs.



This photo taken in the 1950s shows a forecourt without clutter, the focus being on the shops. Paving is consistent and well maintained.

Signage and Advertisements. These development principles should be read in conjunction with the guidance set out in Annex B.4 before considering undertaking any works. Both terraces suffer from poor forecourts, thoughtfor different reasons. St. Bede's, at the western end of Station Road, is dominated by parking, whilst Station Terrace to the east is cluttered with street furniture and has a discordant mixture of hard surfacing materials.

Action A-EB5 Station Road Forecourts

The Council will seek to pursue opportunities to enhance the forecourt areas at St. Bede's and Station Terrace.

Detailed Streetscape Design guidance can be found in Section 7.

- The back lane behind Station Road's north western terraces is perhaps reminiscent of the area's rural origins. Unfortunately other such lanes like this have been covered in tarmac, which is not in keeping with the character and appearance of the Conservation Area. Traditional materials do still survive in other areas. Along Station Road the gullies, drive entrances and road junctions are enlivened with strips of mottled blue glazed bricks or scoria blocks. Their irregularity and shade variations add intricacy to the streetscene and every effort should be made to retain them.
- Whilst the distinctive 1930s Telephone Exchange and former Barclays Bank are visually intrusive in terms of the overall streetscape, they are of architectural interest. The extensive rear extension to the Telephone Exchange is, however, one of the most obtrusive buildings in the area. It spoils the sense of arrival along Sunderland Road and is all too visible from Front Street.

Action A-EB6 The Telephone Exchange

Should the opportunity arise, the Council will prepare a development brief which will seek to retain the original Telephone Exchange building whilst allowing for the demolition of the rear 1960s offshoot.

Article 4 Directions



Station Road is a high quality leafy suburban street, with houses judged at the time of designation as a Conservation Area (1993) to be some of the best conceived and constructed of their period in Tyne and Wear.



St Bede's is a group that retains a great deal of its original character and abundant features including two-storey canted bay windows, window and dormer joinery, pitched dormers, shaped chimney stacks and a deep bracketed cornice. A high proportion of UPVC windows exist but other alterations to front elevations have been more sympathetic.

Article 4 Directions

- Alterations that affect the appearance of a building normally require some form of Consent from the Local Planning Authority. However, certain types of development, particularly in relation to dwellinghouses, can be carried out without consent. You should contact the Council's Area Planning Team before carrying out any alterations in order to confirm whether or not consent is required. Additional guidance is located in Annex B.3. Permitted development, particularly in relation to dwellinghouses, can have unfortunate effects upon the character or appearance of a Conservation Area if carried out in an insensitive manner.
- Article 4 Directions can be imposed in order to control certain alterations to residential dwellings and other works that would otherwise be considered permitted development under the Town and Country Planning (General Permitted Development) Order 1995.
- 6.3 The criteria for selecting properties for proposed Article 4 Directions includes architectural quality and surviving features, the importance of such features to the character and appearance of the individual property and the wider Conservation Area, and the established or potential threat of such features being lost through permitted development.

Action A-EB7 Article 4 Directions

The Council will seek to undertake a comprehensive survey of historic properties within East Boldon Conservation Area with a view to declaring of Article 4 Directions that will preserve and protect important historic and architectural features.

- 6.4 Article 4 Directions may be made to restrict the following categories of development:
 - The enlargement, improvement or other alteration to a dwellinghouse; any alteration to its roof; the construction of a porch; the provision within its curtilage of a building, enclosure, swimming pool, etc; the provision of a hard surface; or the installation of a satellite antenna;
 - The erection, construction, maintenance, improvement or alteration of a gate, fence, wall or other means of enclosure within the curtilage of a dwellinghouse;
 - The painting of the exterior of any part of a dwellinghouse or a building or enclosure within the curtilage of a dwellinghouse; and



Shadwell Towers appears on the Local List. Placing it under an Article 4 Direction would give added protection from loss of features such as the original sash windows at ground floor level.



This original timber panelled door is unique to a small number of properties along Station Terrace, some of which have unfortunately been altered.

- The demolition of all or part of a gate, fence, wall or other means of enclosure within the curtilage of a dwellinghouse.
- Whilst the use of Article 4 Directions does not give the Council powers to require lost features to be reinstated, owners will be encouraged to enhance their properties and given practical advice. Where historic features have been removed post-designation, the Council can take enforcement action against the house owner in order to get them reinstated to the form they were in at the time the Article 4 Direction was made.
- 6.6 The property on the right retains its original features, whereas the property on the left has lost its timber sliding sash windows and decorative timber fascia and canopies. The result is that it has lost its distinctive character. It is unlikely that the owner would be willing to reinstate such features at their own expense. Placing an Article 4 Direction on the terrace could prevent further harm by controlling the materials and design of any future proposals.



Original timber sash windows, timber panelled doors and decorative joinery details add to the overall character and appearance of the Conservation Area. Their removal and replacement with modern designs and materials such as UPVC does incalculable damage to the quality of the buildings and the character and appearance of the Conservation Area.





The Council currently holds a list of Buildings of Acknowledged Architectural Quality or Historic Significance.

This is also sometimes referred to as a Local List. Although these buildings do not benefit from the same statutory protection as Listed Buildings, their inclusion on the Local List draws attention to their value in the local

setting and provides justification, in certain circumstances, for Article 4 Directions to be made to protect these properties from insensitive alterations.

Action A-EB8 Local List

The Council will seek to review and update the current List of Buildings of Acknowledged Quality or Historic Interest with a view to working towards greater protection from demolition and unsympathetic alterations.

Streetscape



This historic passageway linking South Lane with Front Street is reminiscent of the rural origins of East Boldon.



This historic back lane, which lies just outside the Conservation Area boundary, has been re-surfaced in order to bring it up to adoptable standards. This has led to a significant change in the lane's character and appearance.

Streetscape

7.1 The Council aims to promote and enhance the Borough's historic areas through high quality street design and maintenance.

Action A-EB9 Surface Materials

The Council will seek to:

- A) Maintain and restore historic materials and details such as natural stone kerbs;
- B) Ensure new ground surfaces, including footways, carriageways and kerbs relate to and enhance the local context:
- C) Keep paving simple and avoid discordant colours;
- D) Relate surface treatments to their urban, suburban or rural character; and
- Ensure tactile paving integrates with the surrounding paving and that designs, colours and materials harmonise with the overall streetscape.
- 7.2 Given that there is a large variety of types and ages of materials in East Boldon Conservation Area, a palette of materials has been put together to try to deal with these different streetscapes. For example, there are a number or back lanes and historic alleys in East Boldon which differ in character to the main streets. It would not be appropriate, for example, to install paved footways and kerb lines to an area where they do not currently exist as this would destroy the existing character.
- 7.3 The palette of materials should act as a guide rather than as a rule since it is not possible to allocate materials on a street by street basis. The general approach should be informed by a variety of factors, such as the existing treatment, surrounding built form, and whether the street conforms to the historic settlement pattern. Unfortunately, few original materials remain. Since it is not certain what materials would have originally been in situ, it would not be appropriate to simple guess, or 'create heritage'. As such, a modern palette of materials has been devised.
- 7.4 There may be instances where an alternative treatment will be appropriate, such as the shop forecourt areas. Any proposed improvements must enhance the character and appearance of the Conservation Area.

The large variety of unfamiliar materials fragments the streetscape. A plethora of bollards only adds to the overall street clutter.



These traditional Scoria blocks along Station Road should be retained.

Preferred palette of materials for highway maintenance and streetscape improvements:

	Urban	Sub-urban	Historic Back Lanes
Footways	- Lightly textured	Where paved, specify as	- Retain any existing
	pre-cast concrete	per urban footway	grass verges
	- 450mmx600mm	treatment; otherwise	- Existing footways
	- Square edge	standard asphalt	to be replaced with
	- Silver grey		surface dressing in
	 Staggered joints 		an appropriate
	 Longer lengths laid 		finish
	at 90 degrees to		
	the carriageway		
Tactile paving on non-	 Pre-cast concrete 	 Pre-cast concrete 	Avoid
controlled crossings	- 450mmx450mm	- 450mmx450mm	
	- Silver grey	- Silver grey	
Carriageways and parking	Retain existing historic	Retain any existing historic	Standard asphalt
bays	surface treatment, e.g.	surface treatment, e.g.	
	natural stone setts;	natural stone setts;	
	otherwise use standard	otherwise use standard	
	asphalt	asphalt	
Kerbs and gulleys	Retain existing natural	Retain existing natural	Avoid where possible;
	materials; or	materials; or	otherwise install flush kerbs,
	- Lightly textured	- Lightly textured	or splayed kerbs if
	pre-cast concrete	pre-cast concrete	specifically required for
	kerbs	kerbs	retaining grass verges
	- Minimum 225mm	- Minimum 225mm	
	width	width	
	 Silver grey 	- Silver grey	

7.5 There is little in the way of historic street furniture and signage surviving in East Boldon. It has been replaced over the decades by a proliferation of street clutter, the majority of which does little to enhance the Conservation Area. The removal of this clutter is a priority and consideration must be given to the location and design of any new street furniture or signage.



This traditional timber bollard is more in keeping with the character and appearance of the historic core of East Boldon Conservation Area.



Black's Corner was clutter free in the 1950s.



Today, Black's Corner has been complicated by extensive clutter.

Action A-EB10 Street Furniture and Signs

The Council will seek to:

- A) Carry out a streetscape audit;
- B) Retain historic street furniture that reinforces local character and identify and remove superfluous or redundant items;
- C) Reduce signs to a minimum size and number, locate signs on existing posts or buildings where appropriate and locate signposts at the back edge of the pavement where appropriate;
- D) Use contemporary street furniture where there are no historic references;
- E) Wherever possible, eliminate the need for bollards and pedestrian guardrails;
- F) Restrict signs to those that convey essential information only; and
- G) Locate street furniture at the back of pavements where appropriate.
- 7.6 South Tyneside is committed to a Private Finance Initiative (PFI) to repair, replace and manage the Borough's street lighting and highway signs over the next 25 years. Agreement has been reached to allow for 'heritage' street lighting to be installed in identified areas within Conservation Areas where considered appropriate.

Action A-EB11 Street Lighting

The Council will seek to:

- A) Retain historic street lighting that reinforces the local character and identity;
- B) Ensure the height, design and location of replacement street lighting is appropriate to the scale and character of the street and buildings;
- C) Avoid standardised lighting columns and lanterns, instead choosing an appropriate design, light source and level of illumination that relates to a particular area; and
- D) Avoid clutter by mounting lights on buildings where appropriate.
- 7.7 Modern cycle routes are out of keeping in rural villages. It is therefore important that their introduction be treated in a sensitive manner.



Plastic bollards and buff tactile paving are modern interventions that can sit uncomfortably within an otherwise traditional setting.



The instillation of standard crossings is normally considered inappropriate in Conservation Areas.



This bus shelter outside Station Terrace incorporates obtrusive advertisements.

Action A-EB12 Cycle Routes

The Council will seek to:

- A) Avoid obtrusive colours and markings for cycle lanes in Conservation Areas;
- B) Reduce signs to a minimum, both in terms of scale and quantity; and
- C) Design cycle routes as an integral part of the historic streetscape.
- 7.8 Traffic calming measures should be fitted sensitively into the streetscene as though they were part of the original design of an area. Proposals should therefore be based on a careful urban design analysis of the character of an area.

Action A-EB13 Traffic Management and Road Safety

The Council will seek to:

- A) Adopt a minimalist approach. Physical measures should involve minimal visual interference with the established streetscene, keeping signs and other street furniture to a minimum;
- B) Reinforce or enhance local character using traditional features or elements already found in the area:
- C) Avoid the use of contrasting surfaces and materials;
- D) Confine road markings to the minimum necessary for highway safety;
- E) Consider the use of setts to reduce traffic speeds;
- F) Implement reduced width yellow lines on carriageways (e.g. 50mm Primrose yellow); and
- G) Avoid footway build-outs and other features that do not belong in a historic street.
- 7.9 Advertising, and especially illuminated advertising, within the streetscape invariably detracts from the character of the Borough's historic areas.

Action A-EB14 Advertising

The Council will seek to:

A) Resist the introduction of advertising panels in bus shelters; and

[continued ...]

[Action A-EB14 continued ...]

- B) Resist the introduction of banners and other forms of advertisement on lampposts and in other locations that would cause harm to the character or appearance of the Conservation Area.
- 7.10 A common problem within the public realm has been the sub-standard repair of the streetscape by utility companies.



Several site accesses along Front Street have natural stone setts. Utility companies should be required to repair such surfaces on a like for like basis.

Action A-EB15 Utilities

The Council will:

- A) Seek to ensure utility companies reinstate works to the highest standard using appropriate materials and details in accordance with the New Roads and Streetworks Act 1991 and the associated Codes of Practice; and
- B) Investigate the adoption of a permit system that would enable the Local Authority to impose conditions on street works specific to the character of the location.
- 7.11 CCTV is not a major issue in East Boldon, given the nature of this village. However, the Council would like to avoid the inappropriate and insensitive installation of CCTV cameras in future.

Action A-EB16 CCTV

The Council will seek to:

- A) Avoid freestanding columns; and
- B) Avoid locating CCTV equipment in locations that would be visually detrimental to the character and appearance of the Conservation Area.

Annex A: Sustainability Appraisal

A.1 Sustainability Appraisal

Introduction to Sustainable Development

A widely used definition of sustainable development is "Development which meets the needs of the present without compromising the ability of future generations to meet their own needs". Sustainable development, as defined by UK Government, is the integration of social, economic and environmental objectives.

The latest Sustainable Development Strategy introduced by the UK Government contains four priority areas for immediate action, and emphasises a need for changing behaviour to bring about long term sustainability improvements. The four areas for action are:

- Sustainable Consumption and Production
- Climate Change and Energy
- Natural Resource Protection and Environmental Enhancement
- Sustainable Communities

These areas of action or key themes are mirrored throughout a number of South Tyneside's strategic documents such as the Community Strategy and Local Area Agreement, the Environment Strategy, Transforming Together: South Tyneside's Regeneration Strategy and others.

Sustainability Appraisal and Strategic Environmental Assessment

This section is the Sustainability Appraisal (SA) report of the East Boldon Conservation Area Management Plan for the South Tyneside Local Development Framework (LDF). It has been produced following the implementation of the European Commission Directive 2001/42/EC (enacted in the UK under the Environmental Assessment of Plans and Programmes Regulations 2004) which requires a 'Strategic Environmental Assessment' (SEA) of Development Plans, as well as other plans and programmes. This report has also been informed by guidance from the former Office of the Deputy Prime Minister (ODPM) on undertaking a SEA combined with a Sustainability Appraisal.

The Directive seeks to provide for a high level of protection of the environment and to contribute to the integration of environmental considerations into the preparation of plans in order to promote sustainable development. The Sustainability Appraisal extends the consideration of issues to include social and economic factors as well as environmental issues. In consequence, this appraisal considers the effects of the development principles on social, economic and environmental objectives that collectively define sustainability within the Borough. Where those effects are

considered likely to be significantly detrimental, mitigating measures are proposed. These will take the form of proposed amendments to the wording.

There will always be tensions in the process of appraisal. The process makes explicit the potential conflict between economic growth and environmental impacts. Whilst these cannot always be resolved, the appraisal, in highlighting such tensions, is able to provide this information to decision-makers. Decisions can then be taken that are informed, based on evidence and that have sought to balance potentially competing interests.

Whilst no local authority development plan can claim to ever achieve true sustainability, its contribution towards realising sustainability can always be improved. For South Tyneside Council, this completed SA aims to aid this process. The process used is one devised for the Council by Entec UK Limited, who used this to appraise the Council's emerging LDF documents including previous Conservation Area Management Plans.

Introduction to Conservation Area Management Plan Sustainability Appraisal

The East Boldon Conservation Area Management Plan SPD, along with the emerging South Tyneside Local Development Framework (including saved policies from the Unitary Development Plan), will be a material consideration in determining planning applications and assessing their sustainable credentials.

The purpose of this SA is primarily to make development in South Tyneside more sustainable. It seeks to ensure that all development proposals are fully informed by the advice in the regionally agreed document 'Building in Sustainability: A Guide to Sustainable Construction and Development in the North East' (2002), SustaiNE.

This SPD provides the detail to implement saved UDP Policy ENV5 and adopted LDF Core Strategy Policy ST2. There are also a number of other, complementary policies within the Core Strategy, such as those dealing with sustainable urban areas, local character and distinctiveness, biodiversity / geodiversity and protecting natural resources that, when implemented, will also maximise the sustainability impact of this document.

The SPD will be subject to consultation as part of the Local Plan process, although ODPM guidance for Supplementary Planning Documents state that the consultation group be narrower in focus than for a document such as the Local Plan, as there is likely to be more focused, specific interest in a document of this type.

The SA comprised the following stages:

 Appraisal of the SPDs contribution to economic, social and environmental objectives (including consideration of alternative options). Completion of an SA report that focuses upon the key sustainability issues arising from the appraisal and any proposed mitigation measures.

The Appraisal Workshop

The workshop to appraise this SPD was held at South Shields Town Hall on 9th October 2008. It was facilitated by a member of the Strategic Policy Team not directly involved in the production of SPD. The workshop included:

- Lucy Routledge, Historic Environment Officer, Planning Futures, South Tyneside Council
- Les Milne, Urban Design Manager, Planning Futures, South Tyneside Council
- Matt Hawking, Senior Countryside Officer, Strategic Policy Team, South Tyneside Council
- Steve Landells, Area Planning Officer, West Team, South Tyneside Council
- Ben Stubbs, Planning Policy Officer, Strategic Policy Team, South Tyneside Council

SPD15 East Boldon Conservation Area Management Plan		Time	scale	Impact		Scale					
Sustainable Development Objectives	Questions		Long term	Severity	Cumulative	Local	Trans-boundary	Rural	Urban	Commentary	
To create and retain wealth	Will new businesses be created? Will it generate sustainable economic growth? Will it generate new employment? Will it increase average household income?	x	*	т	т	т	x	т	т	The SPD seeks to retain wealth through the preservation or enhancement of residential properties located in the Conservation Area. However, it is considered that the SPD will only have a marginal impact on the creation of 'new' wealth within the Conservation Area.	
To help businesses start up, grow and develop	Will it stimulate an entrepreneurial culture? Will it improve business development and enhance competitiveness? Will it promote growth in key sectors? Will it encourage business diversity?	x	x	x	x	x	x	x	x	There is no direct relationship between the SPD and this objective, as stated in the latter point above. However, the document encourages the local sourcing of materials, although in some cases more importance may be given to the type of material rather than where it is sourced.	
To ensure high and stable levels of employment so everyone can share and contribute to greater prosperity	Will this reduce outward migration? Will this reduce unemployment rates? Will this increase employment rates? Will this reduce the rate of worklessness?	x	х	x	х	x	x	x	х	There is no direct relationship between the SPD and this objective. The document does not specifically attempt to cover these issues.	
To establish and retain a flexible and highly skilled workforce through training and education	Will it improve people's skills? Will it improve educational performances against the national average? Will it encourage retention of people with higher-level skills? Will this encourage links between education and employment at all educational levels? Will this encourage social inclusion?	x	*	т	т	т	т	x	т	The SPD does not specifically attempt to cover these issues. However, there is potential to develop local skills in specialist construction and restoration methods etc.	

SPD15 East Boldon Conservation Area Management Plan	1		Timescale			Scale					
Sustainable Development Objectives	Questions	Short term	Long term	Severity	Cumulative	Local	Trans-boundary	Rural	Urban	Commentary	
To encourage self-sufficiency and local production in Borough	Will it encourage self-sufficiency and local production in South Tyneside?	*	√	т	т	т	т	x	т	This objective is not dealt with by the SPD but there is potential to develop local skills etc., as stated above. It is also considered that any restoration works, for example, are most likely to be carried out by firms operating outside of the Borough's boundary.	
To prevent deterioration and where possible improve local air quality levels for all	Will it prevent deterioration or improve local air quality?	x	x	x	x	x	х	x	x	There is no direct relationship between the SPD and this objective. However, the review of traffic management could result in either positive or negative impacts.	
7. To protect and enhance the quality of the Borough's land and groundwater, rivers and seawaters	Will it reduce pollution of land, groundwater, rivers and the sea? Will it protect and enhance the quality of the Borough's groundwater, rivers and seawaters? Will it encourage use of the Borough's natural assets?	x	x	x	х	x	x	x	x	There is no direct relationship between the SPD and this objective. The document does not specifically attempt to cover these issues.	
To protect and enhance the Borough's coastline and water frontage	Will it manage the coastline in accordance with the Shoreline Management Plan? Will it reduce and minimise the risk to people and properties of flooding? Will it reduce the risk of damage to property by storm events?		x	x	x	x	x	x	x	There is no direct relationship between the SPD and this objective. The document does not specifically attempt to cover these issues.	

SPD15 East Boldon Conservation Area Management Plan			scale	Impact		Scale				
Sustainable Development Objectives	Questions	Short term	Long term	Severity	Cumulative	Local	Trans-boundary	Rural	Urban	Commentary
9. To reduce the causes and the impacts of climate change	Will it lead to an increased proportion of energy needs being met from renewable sources? Will it reduce greenhouse gases and CO2 emissions in line with national targets? Will it improve the Standard Assessment Procedure (SAP) rating of housing in the Borough?	4	*	•		-	-	•		The SPD does not have any specific reference to climate change, but may have adverse effects due to the requirement to use specific materials and construction/restoration methods. However, the protection of buildings and structures within the Conservation Area reduces the need for the construction of new developments, thereby decreasing both the use and transportation of materials. Climate change is specifically dealt with elsewhere in the LDF (e.g. the Core Strategy and SPD1: Sustainable Construction and Development) and across the Council as a whole (e.g. energy efficiency programmes). Such plans and strategies will be implemented within the Conservation Area where possible and appropriate.
To protect and enhance the Borough's bio-diversity and geology	Will it protect and enhance the Borough's bio- diversity? Will it protect and enhance the Borough's designated sites of scientific and natural resource interest? Will it protect and strengthen populations of priority species and enhance priority habitats?	*	*	т	т	т	x	т	т	This objective forms one of the SPD's primary aims. The Management Plan seeks to ensure the protection, preservation and enhancement of the Conservation Area's natural assets, including: bat roosts in older properties, trees/vegetation cover and open spaces. A Borough-wide protected species audit is underway.
11. To protect and enhance the Borough's diversity of cultural heritage	Will it protect and enhance the Borough's diversity of cultural heritage? Will it protect and enhance the Borough's sites and features of historical and archaeological importance? Will it encourage the interpretation and use of cultural assets in the Borough?	*	*	T	T	T T	T T	T	T	This objective forms one of the fundamental aims of the management plan. The SPD seeks to enable the protection, preservation and enhancement of buildings, structures and open spaces across the whole of the Conservation Area. Achieving this objective is considered to be very likely and the effects on the area's cultural heritage would be positive.

SPD15 East Boldon Conservation Area Management Plan		Timescale		Impact		Scale				
Sustainable Development Objectives	Questions	Short term	Long term	Severity	Cumulative	Local	Trans-boundary	Rural	Urban	Commentary
To ensure good accessibility for all to jobs, facilities, goods and services in the Borough	Will it encourage travel (domestic and freight) by means other than private car or HGV? Will it help to reduce traffic congestion and improve road safety? Will it encourage mixed-use development in accessible locations? Will it encourage and promote the use of e-infrastructure including broadband ICT? Will it ensure good accessibility for all to jobs, facilities, goods and services in the Borough to appropriate standards?	x	x	x	x	x	x	x	x	There is no direct relationship between the SPD and this objective. Streetscape design and traffic management must take into account accessibility and visual amenity. In general, the document does not specifically attempt to cover this objective.
To minimise the amount of waste produced and promote sustainable waste management	Will it ensure that the management of waste is consistent with the waste management hierarchy (avoid, reduce, re-use, recycle and residual disposal through the BPEO)? Will it encourage more recycling/ composting? Will it reduce waste production? Will it divert waste from landfill?	x	x	x	x	x	x	x	x	There is no direct relationship between the SPD and this objective. The SPD does not specifically attempt to cover these issues, however, there is reference to the re-use of building materials.
14. To make prudent use of natural resources	Will it minimise the use of water? Will it minimise the demand for raw and finite materials? Will it minimise the use of fossil fuels?	x	х	х	х	х	x	х	х	There is no direct relationship between the SPD and this objective. The SPD does, however, promote the use of appropriate natural materials – one particular significant local natural material of note is magnesian limestone.

SPD15 East Boldon Conservation Area Management Plan		Time	scale	Impact		Scale				
Sustainable Development Objectives	Questions	Short term	Long term	Severity	Cumulative	Local	Trans-boundary	Rural	Urban	Commentary
15. To promote sustainable design and enhance the natural and built environment	Will it encourage high-quality design? Will it encourage higher-density development in accessible locations? Will it promote the construction of homes and commercial buildings to recognised energy efficiency standards, e.g. Eco-Homes and BREEAM? Will it enhance the existing natural and built environment? Will it encourage use of recycled and sustainable building materials and construction methods?	*	*	Ť	T T	Ť	Ť	T T	T T	This objective forms one of the fundamental aims of the management plan. The SPD seeks to promote high-quality and sustainable design, providing positive effects on the natural and built environment. However, there is some conflict due to the encouragement of high-density development in this objective, as some dwellings within the Conservation Area are mid to low density. Indeed any proposals for new development will be resisted, although alterations that enhance the Conservation Area may be permitted in some instances. The SPD is, however, considered to have a significantly positive effect overall in promoting the re-use of traditional materials.
16. To protect and enhance the quality and distinctiveness of the Borough's land and landscapes	Will it minimise development of greenfield land? Will it encourage the remediation of potentially historically affected land? Will it protect special landscape features? Will it maintain or enhance the Borough's stock of trees?	*	*	T T	T T	T	T T	T T	T T	This objective forms one of the fundamental aims of the Management Plan. The SPD seeks to protect the Green Belt, open spaces, special landscape features and tree stock within the Conservation Area.
To maximise the opportunity to redevelop previously developed land (PDL)	Will it maximise the use of PDL?	x	x	x	x	x	x	x	x	There is no direct relationship between the SPD and this objective. The SPD seeks to resist building on previously undeveloped land.

SPD15 East Boldon Conservation Area Management Plan		Times	scale	Impact		Scale				
Sustainable Development Objectives	Questions	Short term	Long term	Severity	Cumulative	Local	Trans-boundary	Rural	Urban	Commentary
To ensure everyone has the opportunity of living in a decent and affordable home and tenure of choice	Will it encourage a mix of housing types, sizes and tenures that meet identified needs? Will it ensure adequate provision of affordable housing? Will it re-use existing housing stock where appropriate?	x	x	x	x	X	x	x	x	The SPD does not have any specific reference to affordable housing and this issue is specifically dealt with elsewhere in the LDF (e.g. SPD4: Affordable Housing). In the context of the Borough, East Boldon is relatively high in housing stock with little to no opportunity of increasing numbers in the foreseeable future.
19. To reduce crime and anti-social behaviour and the fear of crime and anti-social behaviour	Will it reduce crime and anti-social behaviour levels and the fear of these activities? Will it encourage community-led safety? Will it promote the adoption of design measures that reduce crime and the opportunity for it?	*	√	т	т	т	т	т	т	There is no direct relationship between the SPD and this objective. However, the Management Plan seeks to promote the principles of high-quality design throughout with strong links to the principles of designing-out crime. Other examples include a streetscape audit and the recent PFI street lighting initiative.
To improve health and well- being and reduce inequalities in health care and access to it for all	Will it improve access to equal health care for all? Will it reduce health care inequalities among all groups of the Borough? Will it promote a healthier lifestyle with facilities and opportunities for recreation and leisure for all?	*	*	т	х	т	х	т	т	There is no direct relationship between the SPD and this objective. However, the Management Plan seeks to protect Grange Park as a recreation area, which by its nature encourages healthier lifestyles.
21. To promote equality and diversity and protect and strengthen community cohesion Will it promote equality throughout the Borough? Will it address the needs of minority groups within the Borough?		*	√	т	т	т	т	т	т	This objective is not a main aim of the SPD. However, public consultation and establishing longer-term links with the wider community may enhance social cohesion. The document is also available in other languages and formats on request.

SPD15 East Boldon Conservation Area Management Plan			Timescale			Scale	Scale					
Sustainable Development Objectives	Questions	Short term	Long term	Severity	Cumulative	Local	Trans-boundary	Rural	Urban	Commentary		
To increase public involvement in decision making and civic activity	Will it encourage participation in public consultation at all ages and all levels? Will it encourage community inclusion? Will it encourage public empowerment?	√	√	Т	Т	T T	х	x	х	The document aims to involve people of all ages and levels, establishing links with the community. Consultation will be in accordance with the LDF's Statement of Community Involvement, with the involvement of user groups located within the local area.		

A A	Move away significantly	A	Move away marginally	Т	Move towards marginally	T T	Move towards significantly	X	No Relationship	?	Uncertain	✓	Operates at this timescale	-	Not Applicable
--------	-------------------------	---	----------------------	---	-------------------------	--------	----------------------------	---	--------------------	---	-----------	---	----------------------------	---	----------------

Conclusions

In broad terms the Conservation Area Management Plan performs very well against the sustainability appraisal objectives and it provides a robust framework from which to progress sustainable development within East Boldon Conservation Area, which is complementary to the aims within the wider Borough. Through the completion of this SA and the various iterations of the Management Plan the Council has ensured that the development principles performance and contribution towards a more sustainable future is one that has been improved.

The role of the LDF and its portfolio of documents is not to achieve sustainability on its own, but to make a contribution to sustainable development and to be integrated with other strategic documents. The sustainability appraisal process has provided the opportunity for the sustainability issues associated with the management of the Conservation Area to be considered in a prescribed manner (via SEA Directive) by policy makers, consultees and the wider community. The frontloading of such involvement has enabled issues and mitigation to be identified and resolved at earlier stages of the plan making process.

Annex B: Further Guidance

Government Legislation:

Planning and Compulsory Purchase Act 2004

Planning (Listed Buildings and Conservation Areas) Act 1990

Town and Country Planning (General Permitted Development) Order 1995

Town and Country Planning (General Development Procedure) (Amendment) Order 2005

Historic Buildings and Ancient Monuments Act 1953

Ancient Monuments and Archaeological Areas Act 1979

Planning Policy Guidance Note 15: Planning and the Historic Environment (1994)

Planning Policy Guidance Note 16: Archaeology and Planning (1990)

Wildlife and Countryside Act 1981 (as amended)

B.1 Legislation

Introduction

The Council maintains a List of Buildings of Special or Historic Interest, which contains details of all the Listed Buildings in the Borough. Locally Listed Buildings of Acknowledged Architectural Quality or Historic Significance and Conservation Areas are set out in the South Tyneside Unitary Development Plan. The 'saved' UDP policies within this plan provide the basis for determining all planning applications, and remain valid until replaced by the Local Development Framework. If you live in or own an historic building are considering undertaking works to your property, however minor, you are advised to contact the Council to check whether or not planning permission is required. Such works might include the replacement of windows, the rebuilding of a boundary wall, re-roofing, or internal works such as the removal of a chimneybreast.

Listed Buildings

A building may be Listed for its architectural and/or historic interest. The protection of Listed Buildings is the responsibility of the Council under the Planning (Listed Buildings and Conservation Areas) Act 1990, though they are Listed by English Heritage. The protection afforded by this legislation applies to the whole of a Listed Building, any structures attached to it and the land within its curtilage. The term 'building' can in this instance include such items as lamp posts, post boxes, industrial structures, walls and statues, as well as the more conventional building types that include offices and houses. There are 192 Listed Building entries in South Tyneside, making up a total of 249 individual buildings.

Conservation Areas

The Local Planning Authority has a statutory duty to preserve or enhance the character and appearance of designated Conservation Areas. The Planning (Listed Buildings and Conservation Areas) Act 1990 defines a Conservation Area as being 'an area of special architectural or historic interest, the character or appearance of which it is desirable to preserve or enhance'. A Conservation Area can range from a busy city centre to a quiet village street. The decision to designate is based on its character and appearance – factors such as individual buildings or groups of buildings, the historic street pattern, building materials, trees, open spaces and views, and the area's historic associations. There are currently 11 conservation areas in South Tyneside.

Locally Listed Buildings

The degree of protection afforded to a historic building varies according to its significance. Works to Listed Buildings are the most closely controlled because they have been determined by Central Government and English Heritage as having special architectural and/or historic interest. Listed Buildings are followed in significance by buildings identified in the UDP as 'Other Buildings of Acknowledged Architectural Quality or Historic Significance', some of which are covered by an

Article 4 Direction, whether inside a designated Conservation Area or not. Buildings within a Conservation Area can also be covered by an Article 4 Direction for their group value or in recognition of the contribution they make individually to the character and appearance of the Conservation Area.

Planning Permission

In some cases works to properties can be undertaken without the need for planning permission. These rights, known as Permitted Development Rights, are more restrictive in Conservation Areas. With regard to Listed Buildings, even the most minor of alterations will normally require Listed Building Consent.

Article 4 Directions

An Article 4 Direction can be placed on a property to remove all or part of the permitted development rights set out in the Town and Country Planning (General Permitted Development) Order 1995 (as amended). This requires owners/occupiers to obtain permission before undertaking certain works to their property. The Council issues Article 4 Directions in circumstances where specific control over development is required, primarily where the character of a building or an area of acknowledged importance would be threatened by inappropriate development or alterations.

Demolition

Listed Building Consent is always required for the demolition of any Listed Building. Where a building or structure is not Listed but is located within a Conservation Area, permission is required from the Council to demolish the building (where the volume equates to or is greater than 115 cubic meters) or structure. Planning Policy Guidance Note 15: Planning and the Historic Environment states that the demolition of a building must be fully justified with clear and convincing evidence given that all reasonable efforts have been made to sustain its existing use, that alternative viable uses for the building have been explored and that its demolition would produce substantial benefits for the local community before demolition is allowed. The general presumption should be in favour of retaining buildings that make a positive contribution to the character or appearance of a Conservation Area.

Trees in Conservation Areas

Trees are a valuable addition to the landscape and within Conservation Areas all trees are subject to special protection. Some trees are also afforded special status through Tree Preservation Orders, which means that the Local Planning Authority's consent must be obtained before they can be cut down, topped or lopped. In addition, any work to be carried out on trees that are not the subject of a Tree Preservation Order but are sited within the boundary of the Conservation Area must be notified to the LPA 6 weeks in advance of works. The purpose of this requirement is to give the LPA an opportunity to consider bringing the tree under their general control by issuing a Tree Preservation Order (TPO).

Archaeology

The long history of human activity within the Borough is reflected in its rich and diverse heritage of archaeological features. The UDP identifies Areas of Potential Archaeological Significance. Planning Policy Guidance Note 16: Archaeology and Planning advises that before making a planning application, developers should undertake an initial assessment of whether the site is known or likely to contain archaeological remains. This will help define the extent of the archaeological remains within the area of the proposed development and allow for a programme of mitigation to be put in place.

New Development

New buildings or alterations and extensions to buildings within Conservation Areas must be of a high quality design. Proposals must be compatible with the special characteristics of the Conservation Area in which it is located, its buildings, spaces and settings, land uses, scale, form and materials. Where original materials and designs exist, the effect on the building and its neighbours should be considered before introducing alternative designs. If this is not done the resulting mixture of styles and materials can lead to a decline in the character of both the property and the area. The use of non-traditional materials would only be acceptable in a Conservation Area where they form part of an integrated design of high quality and are not considered to harm the appearance or character of that area.

Urgent Works Notices

An Urgent Works Notice is served under section 54 of the Planning (Listed Buildings and Conservation Areas) Act 1990 as amended, and can be served on a vacant (or vacant parts of a) Listed Building where works are urgently necessary for its preservation. In exceptional circumstance there are special powers available to the Secretary of State to authorise the use of these powers to an unlisted building in a Conservation Area where the preservation of the building is important for maintaining the character or appearance of the area (section 76 of the above Act). The works that can be implemented include:

- Making the building weather tight;
- Making the building safe from structural collapse; and
- Preventing unauthorised entry, vandalism or theft.

Repairs Notices

A Repairs Notice can be served under section 48 of the Planning (Listed Buildings and Conservation Areas) Act 1990, only in relation to a Listed Building. The Notice requires the building owner to comply with a schedule of works, which can be used to put the building back into the condition as of the date of Listing. A Repairs Notice allows for a much more comprehensive repairs scheme than the Urgent Works Notice.

Section 215 Notices

A local authority may also use its general planning powers to serve a Section 215 Notice on the owner or occupier of any land or building whose condition is adversely affecting the amenity of the area, particularly within a Conservation Area. Such a notice requires the person responsible to clean up the site or building, or the Local Authority can carry out the work itself and reclaim the cost from the owner. Section 215 is a relatively straightforward power that can deliver important improvements to amenity.

Statutory Protected Sites and Protected Species

A number of Conservation Areas within the Borough are sited in environmentally sensitive locations and some areas are subject to designations such as Sites of Special Scientific Interest (SSSI) or Local Wildlife Sites. Natural England must be consulted on development proposals sited within, adjacent to or which may affect the integrity of an SSSI, Ramsar Site, Special Protection Area or Special Area of Conservation. The council's Countryside Team can advise on other designated sites.

Due to the relatively high percentage of historic buildings, mature gardens and green space in Conservation Areas, there is potential for protected species, such as bats and nesting birds, to be present. The presence of a protected species is a material consideration when the Local Planning Authority is considering a development proposal, which if carried out would be likely to result in harm to the protected species or its habitat. Avoidance mitigation and/or compensation measures may be required. Surveys for protected species must be undertaken prior to the determination of a planning application, otherwise the application is not valid. Information on when a protected species survey would be required can be found in the Tyne & Wear Validation Requirements document available online.

Regardless of whether Planning or Conservation Area consent is required for a specific action, protected species must be considered when undertaking maintenance, building and development works to ensure that offences are not committed.

All British bats and their roosts are protected by both UK and European legislation. This legal protection extends to any place that a bat uses for shelter or protection whether bats are present or not. Bats must be considered when undertaking any kind of work to buildings, particularly work which will affect or come within 2 metres of the roofline (e.g. replacing barge boards, soffits, re-roofing, etc.) and also works affecting old trees with cracks, holes or ivy. Should bats or signs of bats be discovered at any stage during works, work must stop immediately and advice sought from Natural England. Failure to do this may result in an offence being committed and could lead to prosecution. Free advice on bats is available from the Natural England Bat Advice Line on 0845 1300 228.

All wild birds nests are protected from damage or destruction whilst being built or in use under the Wildlife and Countryside Act (WCA) 1981. In addition, some birds and their young are given extra protection from disturbance; these species are listed under Schedule 1 of the WCA and include barn owl. Nesting wild birds must be considered when undertaking any kind of work to trees and other vegetation, and also to buildings where species such as barn owl, swallow and house martin may be present. Works should be timed to avoid the bird breeding season, typically February - August inclusive, unless it can be determined that nesting birds are not present.

The Council's Countryside Team can provide advice on protected sites and species.

Heritage Protection Reform

Since 2000, Central Government and English Heritage have been improving the way heritage is looked after and identified. Some changes under Heritage Protection Reform have already been achieved, and some will take place under future planning policy statements and guidance and heritage protection legislation. The new system will close gaps in protection and see decisions made at a local level and by English Heritage instead of Central Government. The main aims and objectives include:

Identification of Historic Assets:

- English Heritage will consult the public on the priorities for future places, sites and buildings to be designated;
- Owners of historic places will be consulted when the site is being considered for designation and will also have a new
 right of appeal to the Secretary of State against English Heritage's decision. Interim legal protection will be
 introduced for historic places being considered for designation to prevent damage or hasty demolition;
- The new system will bring all of England's heritage assets together in one single, publicly accessible register. This statutory register will be available online and will explain what is special and why. For the first time maritime wrecks and World Heritage Sites will be included. Currently, buildings, parks and gardens, archaeological assets and battlefields are recorded on separate systems. The different names and processes for recognizing different types of site (which include listing, scheduling and registration) are over-complicated and often confusing to the public; and
- English Heritage will become responsible for decisions on designation and there will be a new right of appeal to Government. There will be a clear separation of roles between English Heritage and Government, instead of the current duplication of work.

Managing Historic Assets:

A single 'Historic Asset Consent' will replace separate Listed Building and Scheduled Monument Consent.
Conservation Area Consent will be merged with Planning Permission. This simplification will also help alleviate
conservation bottlenecks in the current system, which can create extra administration for staff and slow down
planning cases;

- Local authorities will be given the powers to grant all new Historic Asset Consents, abolishing the role of central government in granting Scheduled Monument Consent (around 2% of all applications). English Heritage will give expert advice where applicable, as it does currently; and
- Heritage Partnership Agreements between owners, Local Planning Authorities and English Heritage will let
 agreed work take place without the need for time-consuming, repetitive consent applications for large or complex
 sites such as office blocks, university campuses, or groups of similar assets in single management, such as
 railway stations. Pilot projects trialing Heritage Partnership Agreements all over the country have been very
 successful and made life easier for owners and historic environment staff alike.

B.2 Assessing Applications for Consent

Introduction

Consent from the Council is normally required to carry out works to historic buildings. In considering applications the Council will apply the following requirements:

Listed Buildings and Other Buildings of Acknowledged Architectural Quality or Historic Significance (Local List)

- The replacement of architectural features and materials that are capable of repair and renovation will be resisted:
- New or replacement architectural features shall replicate the design and materials of those original to the building or, where this is not possible due to lack of evidence, be in keeping with the age and character of the building and/or the area;
- Historic architectural features should be retained and, if replacement is necessary, traditional materials and methods should be used to replicate the original;
- The design of a proposed extension or conservatory should be in keeping with the period and design of the original building and should not adversely affect the character of the building or its setting; and
- Satellite dishes should not be placed on a visually prominent elevation but be placed in the least noticeable position, and preferably within the garden to avoid damaging historic buildings.

Non-residential Buildings and Flats located within Conservation Areas

• The replacement of architectural features and materials that are capable of repair and renovation will be resisted;

- New or replacement architectural features should respect the design and materials of the original to the building and be in keeping with the age and character of the building and/or the area on elevations that are not visible from the public realm;
- The use of appropriately designed UPVC windows, doors and rainwater goods may be appropriate, subject to consent, on elevations that are not visible from the public realm;
- Proposed conservatories should respect the design and construction materials of the original building and/or area, and the use of UPVC may be appropriate, subject to consent, on elevations that are not visible from the public realm;
- Replacement roofs should respect the design and materials of the original and the age and character of the building and/or the area;
- New roofs should utilise traditional materials on elevations which would be visible from the public realm;
- Satellite dishes should not be placed in a visually prominent position.

New Developments within Conservation Areas

- Replacement architectural features should respect the design and material of the original and be in keeping with the building and/or the area;
- Architectural features should not be replaced with non-traditional materials on elevations that would be visible from the public realm;
- Proposed conservatories should respect the design and materials of the original building and the character of the area, and the use of UPVC may be appropriate, subject to consent, on elevations that are not visible from the public realm;
- Replacement roofs should respect the design and materials of the original and the building and/or the area.
- New roofs should utilise traditional materials on elevations which would be visible from the public realm;
 and
- Satellite dishes and flues should be placed in the least noticeable position.

Other Buildings within Conservation Areas

- When installing or replacing architectural features, property owners are encouraged to respect the
 design and materials of those original to the building and to ensure that the works are in keeping with
 the age and character of the building and/or area;
- When proposing to build conservatories, property owners are encouraged to respect the design and materials of the original building and/or area;
- New roofs should utilise traditional materials on elevations which would be visible from the public realm;

- The Council encourages the retention of original decorative features to roofs and, if replacement is necessary, traditional materials and designs should be used; and
- Satellite dishes and flues should be placed in the least noticeable position.

Before starting works to an historic building or any building in a Conservation Area, you are advised to contact the Council for advice and information. The Council operates an enquiry service, which can assist in establishing whether specific consent is required, and can provide design guidance. Enquiries should be made in writing and be accompanied by sketches clearly identifying the form of development proposed and external dimensions. Scale plans produced by an architect are not needed at this stage. Information on any previous extensions to the property, including dimensions, should also be included.

B.3 Detailed Guidance on Repairs, Alterations and Extensions

Introduction

This section provides more detailed guidance to those wishing to repair, alter or extend historic buildings within a Conservation Area. This guidance should be read alongside *The Repair of Historic Buildings: Advice on Principles and Methods* published by English Heritage, which provides additional detailed information on the repair of historic buildings. Before starting any works, property owners are advised to contact the Council.

Roofs

The roof is often an important feature of a historic building and the roofscape can often make a significant contribution to the character of the area. The retention of its original structure, shape, materials and features is important.

Historic roofing materials and features such as chimneystacks, chimney pots, dormers, roof lights, as well as decorative ridge tiles and finials all form an integral part of the character of the building and the area. The loss or inappropriate alteration of historic materials and features is likely to be harmful to the character and appearance of historic buildings and areas.

The Council encourages the retention and reinstatement of traditional roofing materials, which in this area are predominantly natural Welsh slate with some examples of various types of clay tile.

When roofing materials are replaced, it is important that as much as possible of the original material is re-used. When practical, original material should be re-used on visible areas, with matching new materials sited on less visible parts.

The addition of modern features is likely to be harmful to the character and appearance of the building and area, and should be avoided at all times. When replacement of materials and features becomes necessary, the replacement should respect the design and material of the original and the age and character of the building and/or the area.

Original dormers should be retained and carefully repaired. If beyond repair they should be reconstructed using traditional materials with all historic features reproduced. Enlargement of existing dormers on principle elevations are not normally acceptable. Where new dormers would be inappropriate to the type of building or the proposed position, new 'conservation' roof lights (those that lie flush with the roofline) may be acceptable, but not on prominent roof slopes.

Chimneys

Chimneystacks are both decorative and functional features of the roofscape and can be important indicators of the age of a building and its internal layout, and they should normally be retained, even when no longer required. Chimney pots can sometimes be valuable decorative features in their own right and are an important as part of the roofscape, which will be damaged if they are removed or replaced with an inappropriate type.

Fascias

Features such as timber bargeboards and fascias should be preserved and, if replacement becomes necessary, it should wherever possible replicate the design and materials of those original to the building. The addition of bargeboards and fascias to buildings that did not previously have such a feature will normally be resisted, as they would detract from the character of the building or the area.

Walls

Walls are the main structural fabric of any building. Alterations to the wall surfaces will have a significant impact on the overall appearance of a historic building. Every effort should be made to retain or re-use original facing brickwork and stonework. Alterations or repairs to external walls should respect the original materials and endeavor to match them in appearance.

Particular care should be paid to re-pointing brick or stonework. Methods should be employed to minimize damage to historic building materials. In particular:

- Sound, original mortars should be left in place;
- Removal of defective mortar should be carried out using hand tools to avoid damaging brick or stonework;
- The new mortar should always be 'softer' than the brick or stonework;
- Choose the right sand for the correct finish (generally, sharp sands work better than soft sands, with coarser sands being beneficial for thicker mortar joints);



This wall has been re-pointed using a cement-based mortar. The softer stonework has eroded, leaving behind the hard mortar.



This cement render has failed, leaving behind brickwork that has been damaged as a result of the impermeable render trapping water inside the wall (freeze-thaw action). A lime render would have allowed the water to harmlessly evaporate.



Abrasive cleaning causes permanent damage to brickwork. This has been compounded by the use of inappropriate cement mortar and poor quality re-pointing.

- In principle, there must be sufficient lime to bind all the aggregate particles together: too little lime will result in a weak mortar: too much lime will increase the risk of shrinkage cracking when the mortar dries out; and
- Recessed finishes should be avoided as they can be vulnerable to further weathering.

Additional advice on mortar mixes and finishes can be sought from the Council's Historic Environment Officer.

Brick or stonework should not normally be rendered unless the surface was rendered originally. It may be necessary to remove more recently applied render if this is damaging the surface beneath (such as cement-based render). Previously unpainted surfaces should not normally be painted over. Where a building is already painted, a change of colour could be harmful to the building's character and appearance.

Cleaning can have a marked effect on the character of historic buildings and can also irreparably damage the historic fabric. The cleaning of an individual building within a terrace would obviously affect the appearance of the terrace as a whole. All cleaning methods can cause damage if carelessly handled. Advice should be sought from the Council before undertaking such works. Methods including abrasive and chemical cleaning can damage wall surfaces and destroy detail and should generally be avoided. Consideration should also be given as to whether such cleaning is both necessary and worthwhile to remove corrosive dirt or to bring a major improvement in appearance.

Windows and Doors

Door and window openings establish the character of an elevation and should not generally be altered in their proportions or details. The depth to which window frames are recessed within a wall is a varying historical feature of importance and greatly affects the character of a building. In most situations timber should be used for the replacement of historic windows and doors, although repair of the original fabric is always preferable.

UPVC is not considered an acceptable material for use within Conservation Areas. It cannot satisfactorily replicate the historic detailing and character of these features. UPVC windows and doors can also degrade and discolour; they are not completely maintenance free and can be difficult to repair. Developments in timber preservation, finishing materials and the manufacturing process can produce timber windows and doors with a potentially longer life than UPVC.

Windows

The size and shape of window openings, window frame details, the arrangement and detail of glazing bars, and the method of opening are all important characteristics of a historic building. The traditional material used for windows in most historic buildings is timber, although occasionally the original windows are metal. It can often be difficult to introduce new materials without altering the appearance or character of the area. For this reason, products such as UPVC are not considered acceptable in Conservation Areas.

Doors

Doorways form an important element of historic buildings and can add to the character of conservation areas. Together with the door surround, fanlight, steps and original door furniture, doors can provide a significant and prominent feature. In recent years there has been a trend towards the replacement of historic timber front doors with modern doors of inappropriate materials and design. To preserve the character and appearance of historic buildings and areas, it is important to retain the original front door, door surround, fanlight and other features wherever possible. When necessary, replacement or repaired doors should accurately replicate the original design in all respects.

Rainwater Goods

Original rainwater goods are an integral part of the design and character of an historic building. They will normally be cast iron, which if properly maintained may last many years longer than replacement plastic goods.

Cast iron gutters, down pipes and hopper heads etc. should be retained wherever possible. Where rainwater goods are required to be renewed, the replacement should replicate the original in all respects. Suitably profiled aluminium may be an acceptable alternative to cast iron in certain situations. However, plastic rainwater goods should be avoided on buildings where cast iron has been previously been used. Additional rainwater goods should be kept to a minimum and should not disturb or break through any decorative architectural features.

Similarly, lead lined timber box guttering should be retained and repaired or otherwise, where this is not possible, reinstated on a like for like basis.

Boundary Walls and Railings

Boundary walls and railings are important architectural and streetscape features. The loss or alteration of these features over time has been detrimental to the overall character of the Borough's historic areas and buildings. Distinctive boundary elements include brick and stone walls, gates, cast iron railings, and stone and brick plinths and piers. Historic boundaries should be retained, repaired or reinstated as necessary using appropriate techniques and detailing to match the original. Boundary walls constructed in magnesian limestone are an important local feature. Particular care should be taken to repair or reinstate these walls using appropriate techniques and materials, as detailed above. Stonework should be locally sourced limestone, random coursed with the natural bedding plane of the stone generally laid horizontally.

Conservatories and Extensions

Modern extensions should not dominate the existing building in scale, material or location. There will always be some historic buildings where any extension would be damaging and will not be permitted. Successful extensions require the application of an intimate knowledge of the building type that is being extended together with a sensitive handling of scale and form. The extension of a property by the construction of a conservatory has become increasingly popular.

Supplementary Planning Guidance Note 3 contains the Council's policies relating to the erection of conservatories. In addition to the development principles set out in this document, conservatories on historic buildings or buildings in Conservation Areas should be constructed of materials that are sympathetic to the original building and the general character of the area.

Minor Additions

Features such as aerials, satellite dishes, heating system flues and vents should be kept to a minimum, and where necessary should be installed in locations and in a manner that will not harm the appearance or character of the building or area.

Energy Conservation and Micro Renewable Energy Installation

In deciding on how best to incorporate a renewable technology, the principles of minimum intervention and reversibility should be adopted whenever and wherever possible. Installing a wind turbine will probably need planning permission.

Damage to the building's fabric can be minimised with careful planning. The acceptability of the installation will depend on the historic significance of the building or site being adapted. You are strongly advised to discuss the proposals informally with historic environment staff from the council.

Additional guidance can be found in the following publications:

- Energy Conservation in Traditional Buildings (2008), English Heritage
- Micro Wind Generation and Traditional Buildings (2008), English Heritage

There is some concern about the potential negative effects of wind turbines on wild animals – birds and bats in particular – that make historic buildings their homes. Roosting and nesting sites, access points and flight paths all need to be considered in any assessment of the impact a wind turbine, its installation and subsequent maintenance might have on their activities.

The Royal Society for the Protection of Birds (RSPB) has information on wind farm installations and on the problem of birds colliding with large turbines. The Bat Conservation Trust notes that bats have been found dead under large wind farm installations. All bats and many birds are legally protected. Natural England should be consulted at an early stage in the planning of a wind turbine installation of any size, especially on or near buildings known to be frequented by wildlife or in areas used by protected wildlife.

B.4 Shopfront Design Guidance

Introduction

Shopfronts are the main advertisement for retailers and when designed well can attract shoppers and encourage them to stay and spend money. Shops are also seen as part of the wider street scene, rather than in isolation, and a high quality environment can attract other businesses and encourage people to live in the area.

Responding to and where appropriate enforcing local context is important in all shopfront development proposals. This requirement is particularly important within Conservation Areas. In historic streets it may be appropriate for the shopfront to entail historic design elements, regardless of whether a historic reference is available. In a locality where the majority of buildings are not historic, and no references are available, it may be equally as acceptable to install a modern shopfront which entails modern interpretations of historic elements.

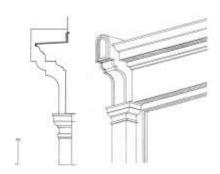
Shopfront Principles

Shopfronts are made up of many elements. A good shopfront integrates all these elements to create a shopfront that respects the building it sits in and the wider streetscene. A well designed shopfront, whether historic or modern, will:

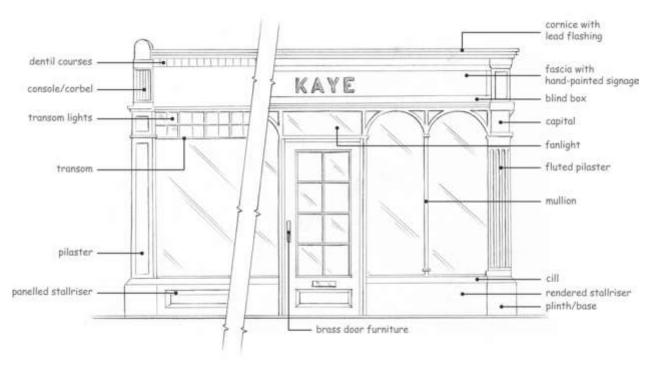
- Be constructed from high quality materials;
- Respect the character and appearance of the building and the street into which it is installed;
- Respect the character and appearance of the local area; and
- Be accessible.

Elements of a Shopfront

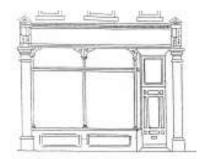
Fascia: The fascia normally displays the name of the shop, the type of business and the street number. Fascia signs can be inclined forwards at a shallow angle so as to be more easily read by people at street level, depending on the design of the shopfront. Where stone or brick capitals are positioned on top of pilasters to either side of the shop window, the fascia sign should normally be no deeper than the height of these capitals and should never obscure them. If capitals and comice are absent, the fascia sign of the shopfront should be at an appropriate height for the architecture of the building and should not rise above the first floor cill height and ideally should create a new cornice. Fascias do not traditionally exceed one fifth of the depth of a shopfront. Where a false ceiling or structural beam is being inserted within the shop it will not be appropriate to increase the fascia depth in conjunction with it. Other methods should be considered such as setting back and forming a splayed bulkhead, or in the use of an obscured glazed transom light or sub fascia.



A section through the upper part of a typical shopfront (left) and in 3-dimensions (right).



- Pilasters: Pilasters are normally structural elements that frame either side of a shopfront and emphasise the subdivision of a street frontage into separate units. When a single shopfront covers the width of two or more separate buildings, the shopfront should respect the individual identity of each building and break up the frontage using pilasters.
- Stallriser: Stallrisers consist of solid panels below shop windows, providing a visual base to the shopfront. Stallrisers are traditionally constructed of stone, render or panelled timber and should be at least 500mm deep, incorporating a solid up stand of at least 150mm, although the base of the pilasters or existing traditional stallrisers in adjacent units will normally determine the height. Timber stallrisers should be recessed panelling with bolection mouldings or raised and fielded panels. Planted or nailed on mouldings are not acceptable. The general design and details of mouldings and cills should respect the architectural period of the property. Plastic panelling is generally not appropriate.
- Windows: Windows should always be in proportion with the elevation of the building and should be slightly
 recessed from the pilasters. Individual windows should not be so large as to have a dominating or disruptive
 effect within the streetscene. Large expanses of glass are generally unacceptable alongside traditional



The shopfront above has a fascia that is in proportion with the overall scale and appearance of the shopfront.



The modern shopfront above is devoid of any architectural features and is dominated by an overly large fascia.

- shopfronts. Windows should be subdivided by means of mullions (upright posts) or transoms (horizontal members) or a centrally located doorway.
- Doorways: Doorways are an important element of the shopfront. The position of the doorway can be flush or
 recessed, to the side of the shop or in the centre, but should always respect the symmetry and scale of the
 building into which the shopfront forms a part. An insensitive location can result in a confusing appearance
 when the ground and upper storeys are seen together. With smaller shopfronts, doorways can often be
 placed to one side with good effect. Doors should be in a style and material that is in keeping with the rest
 of the shopfront and the building as a whole.

Together these elements should provide an overall vertical emphasis to the shopfront.

Signage

As well as their relationship with the shopfront, signage also has a wider visual impact on the shopping environment. Hand painted lettering on timber fascias is the preferred option, although individual cast metal letters can be appropriate in some instances. Wherever possible, script style and scale should compliment the period of the building and the scale of the space available and should not exceed ¾ of the depth of the fascia. Mounted perspex strip signage is not acceptable, nor is box signage. The colour scheme should complement the shop window frames.

Hanging or projecting signs can also be used to good effect when a building does not have a shopfront. They can also add interest to the street scene and impart a historic atmosphere. The traditional projecting or hanging sign was often painted and hung from a decorative bracket. Wherever these brackets exist, they should be retained. New brackets and signs should be of a sympathetic scale, and complement the scale of the building. Generally, projecting signs at fascia level should be a maximum of 0.2 square metres, e.g. 500mm x 400mm. As a general rule hanging signs above the fascia level, should not exceed 600mm wide by 800mm high. The content of the sign should be kept simple and visible on both sides. Such signs should not come below 2.5 metres over pavement level, or project over the carriageway or conceal traffic signs.

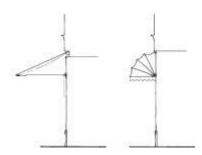
Projecting box signs will not normally be acceptable in historic areas.

Where a business exists in upper floors or occupies another part of a building, signs should take the form of lettering applied directly to windowpanes. Brass plaques at ground floor level can be acceptable, but should be in scale with the building and generally no bigger than 300mm x 225mm.

Where retail premises have no fascia or where there is no conventional display window, the best solution is usually to signwrite on the window, e.g. "gold leaf' or frosted lettering. Individually applied lettering attached directly onto the façade

ALTON

Discreet strip lighting concealed underneath the cornice.



Traditional blind shown on the left is fully retractable. The Dutch blind on the right, however, is unattractive and permanently obstructs the shopfront.

can also be appropriate and is often more successful than a flat board sign, although care must be taken to ensure that no damage is carried out to historic fabric.

In new commercial buildings, or those that were erected in the latter 20th Century, it may not be appropriate to design a replacement shop front based on traditional details. Here, the following principles should be considered:

- Whichever choice of design is adopted, the project should not be considered in isolation.
- The proportion, scale, materials and design of the existing building and any relevant adjacent buildings should normally provide the inspiration.

Discontinuance action will be taken to secure the removal of existing advertisements that have a serious adverse affect on the character or appearance of a Conservation Area.

Lighting

Proposals for lighting will only be considered where it can be demonstrated to be absolutely necessary since street lighting will normally be sufficient to illuminate a shopfront. The use of large spotlights and brass 'swan neck' lamps or internally illuminated box signs where the background of the whole fascia is illuminated is not acceptable. The most appropriate means of external illumination is through the use of strip lighting discreetly sited under the cornice, or there may be space behind a traditional timber fascia for electric gear to provide back lighting for halo or individual lettering. When it can be demonstrated that a projecting sign needs to be illuminated, a purpose designed light should be fitted into the top. To ensure that illumination does not appear excessive, spotlights should focus on the script only.

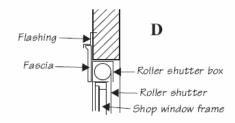
Blinds

Blinds can add colour and interest to the street scene if they are appropriate to the period and character of the Conservation Area. Existing traditional canvas blinds and blind boxes are valuable features which should be retained and repaired. Where new blinds are considered necessary and appropriate, they should form an integral part of the shopfront design and be fully retractable. Traditional canvas roller blinds with a matt finish are usually better suited to older buildings and should be constructed with wood frames and battens. These have the advantage of being concealed from view when fully retracted within the blind box.

Permanently fixed round edged Dutch blinds are unsuitable in historic areas.

Shopfront Security

Whilst the Council recognises the importance of shopfront security, measures such as solid steel roller shutters are not appropriate features. Aside from detracting from the appearance of a shopfront, solid shutters do not allow light to pass through to the street. On streets where the majority of units have solid shutters this can create a lifeless and hostile



The above section shows a roller shutter that has been designed as an integral part of a new shopfront. The shutter box is hidden behind the fascia and the roller shutter is installed behind the glazing. In such instances only open grille shutters will be acceptable.

Installing shutters into existing shopfronts may require a slightly different design approach since there may not be enough room behind the fascia. Further guidance should be sought from the Council.

environment, discouraging pedestrians from using the area and consequently increase opportunities for crime and intensify fear of crime.

There are several ways in which crime and vandalism can be mitigated through good design and the careful consideration of materials. The following approaches will increase security whilst having a minimal effect on visual amenity:

- Glazing: Toughened laminated glass is strong and can be installed without changing the appearance of a shopfront. Older shopfronts may have glazing bars or mullions that are not strong enough to take the extra weight of laminated glass. However, reducing the size of glazing can prevent access to a shop. Smaller panes are also cheaper to replace if broken;
- Internal screens can be fitted behind the window display. These can prevent intruders accessing the main part of the shop;
- Removable Grilles: Traditional steel grilles of mesh type construction can offer protection to shopfronts whilst still allowing views into the shop. Each display window should have an individual grille and be finished in an appropriate colour to match the shopfront. They should be removed completely during daytime opening hours:
- External Grilles and Shutters: External shutters are generally viewed as undesirable in Conservation Areas unless is can be demonstrated that the types proposed will not harm the character or appearance of the building or Conservation Area;
- Reinforced stallrisers (stallrisers can incorporate a reinforced element to resist ram raiding); and
- Solid doors: traditional panelled doors generally provide better security than their modern equivalents and can be reinforced with sheet metal and upgraded locks.

The Council will continue to determine each application on its individual merits and within the framework of this guidance and the LDF.

Accessibility and the Disability Discrimination Act 1995

South Tyneside Council is committed to improving access to shops and other facilities for everyone. Alterations to and the replacement of shopfronts often provide an opportunity to improve physical access to premises. When installing new shopfronts, appropriate provision should be made for the disabled, elderly and those with children in prams/pushchairs to all principal public entrances and exists.

The Disability Discrimination Act 1995 (DDA) places certain duties on shopkeepers to make reasonable physical alterations to improve access to their goods and services. This requirement became law in 2004. The DDA does not

override existing legislation, so works that currently require Planning Permission, Listed Building Consent, or other statutory permission, will continue to do so.

Early pre-application discussions with the Council's Area Planning Team will ensure the best chance of securing adequate access measures that also meet conservation requirements. Where disabled access is a requirement of a development involving a Listed Building or a building within a Conservation Area, the Council will consider its impact on the building's character and appearance in determining the acceptability of the proposal and will offer.

Consents

Proposals to replace or alter shopfronts will normally require the consent of the local planning authority. The following consents may be required and applicants are advised to contact the Area Planning Team to confirm which consents are required:

- Planning Permission: Almost all schemes for new shopfronts, replacement shopfronts and alterations to
 existing shopfronts will require planning permission. Only when repair or minor alterations that do not
 materially affect the appearance of the building, are proposed, will this not be necessary. Within
 Conservation Areas the same guidelines apply. The design of the shopfront will, however, be closely
 examined to assess its contribution towards preserving or enhancing the character of the Conservation
 Area.
- Advertisement Consent: Schemes for illuminated advertising signs, projecting signs and illuminated signs are likely to need Advertisement Consent. Consent for ordinary non-illuminated signs may not be needed.
- Listed Building Consent: If the building is Listed then changes to the frontage are also likely to require Listed Building Consent.
- Building Regulations Consent: Any structural alterations or significant changes to a shopfront are likely to require consent. Consent may not be necessary if the proposals involve the replacement of a shopfront in a similar style to the existing.

For specific guidance on whether your proposals will require any planning or other consents you are advised to contact the Area Planning Team on (0191) 424 7421 or email planning.enquiries@southtyneside.gov.uk.

B.5 References and Further Reading

Note: Following the reorganisation of national government, the responsibilities of the following departments have been transferred to the newly created Department for Communities and Local Government (DCLG): Department of the

Environment (DoE); Department for the Environment, Transport and the Regions (DETR); Department for Transport, Local Government and the Regions (DTLR); and Office of the Deputy Prime Minister (ODPM).

National Conservation Policy and Guidance

Town and Country Planning Act 1990 Section 215: Best Practice Guidance (2005), ODPM

Planning Policy Statement 1 (PPS1): Delivering Sustainable Development (2005), ODPM

Planning Policy Statement 3 (PPS3): Housing (2000), ODPM

Planning Policy Guidance Note 9: Biodiversity and Geological Conservation (2005), ODPM

Planning Policy Guidance Note 15 (PPG15): Planning and the Historic Environment (1994), DoE/Department of National Heritage

Planning Policy Guidance Note 16 (PPG16): Archaeology and Planning (1990), DoE

Guidance on the Management of Conservation Areas (2005), English Heritage

Guidance on Conservation Area Appraisals (2005), English Heritage

Power of Place: The Future of the Historic Environment (2000), English Heritage

Enabling Development and the Conservation of Historic Assets (2001), English Heritage

The Repair of Historic Buildings: Advice on Principles and Methods (1995), English Heritage

Guide to the Principles of the Conservation of Historic Buildings: BS 7913:1998 (1998), British Standards Institute

Micro Wind Generation and Traditional Buildings (2008), English Heritage

Energy Conservation in Traditional Buildings (2008), English Heritage

Urban Design Policy and Guidance

Building in Context: New Development in Historic Areas (2001), English Heritage/ Commission for Architecture and the Built Environment (CABE)

Streets for All (2000), English Heritage/ Department for Transport (DfT)

Streets for All Summary (2004), English Heritage

Streets for All – North East (2005), English Heritage/DfT

Paving the Way: How We Can Achieve Clean, Safe and Attractive Streets (2002), CABE/DETR

Traffic Measures in Historic Towns: An Introduction to Good Practice (1993), Civic Trust/ English Historic Towns Forum

Design Review: Guidance on how CABE Evaluates Quality in Architecture and Urban Design (2002), CABE

Urban Design Compendium (2000), English Partnerships/The Housing Corporation

Streetscape Guidance

South Tyneside Urban Design Framework (2005), South Tyneside Council

South Tyneside Streetscape Design Guide (2006), South Tyneside Council

South Tyneside Street Design Manual

Streets for All (2000), English Heritage/Department for Transport (DfT)

Streets for All Summary (2004), English Heritage

Streets for All - North East Region (2005), English Heritage/DfT

Paving the Way: How We Can Achieve Clean, Safe and Attractive Streets (2002), CABE/Department of the

Environment, Transport and the Regions (DETR)

Traffic Measures in Historic Towns: An Introduction to Good Practice (1993), Civic Trust/English Historic Towns Forum

English Heritage: Street Improvements in Historic Areas, 1993

Urban Design Compendium (2000), English Partnerships/ The Housing Corporation

Local Policy and Guidance

East Boldon Conservation Area Character Appraisal (2006), North of England Civic Trust

South Tyneside Urban Design Framework (2005), South Tyneside Council

South Tyneside Streetscape Design Guide (2006), South Tyneside Council

South Tyneside Local Development Framework: Core Strategy Submission Draft (2006), South Tyneside Council

South Tyneside Site Specific Allocations

South Tyneside Unitary Development Plan (1999), South Tyneside Council

Supplementary Planning Guidance Note 3: Policy for Conservatories (1994), South Tyneside Council

Spirit of South Tyneside: South Tyneside's Community and Local Neighbourhood Renewal Strategy and Local Area Agreement (May 2008)

Transforming Together: South Tyneside's Regeneration Strategy (2004), South Tyneside Council

The North East of England Plan Regional Spatial Strategy to 2021 (RSS)

Building in Sustainability: A Guide to Sustainable Construction and Development in the North East (2002), SustaiNE

Document Reference Number:

Comms/1286/JAN2009

To find out more about the new Local Development Framework, contact:

Spatial Planning Team, Regulatory Services, South Tyneside Council, Town Hall and Civic Offices, Westoe Road, South Shields, Tyne and Wear, NE33 2RL

Telephone: (0191) 424 7688

Email: idf@southtyneside.gov.uk

Visit: www.southtyneside.info/planning

If you know someone who would like this information in a different format, for example Braille, audio tape and languages other than English, these can be provided, on request, by contacting the Communications Unit on 0191 424 7385.